

Government of Nepal Ministry of Health and Population Department of Health Services

SITREP NO.

27

Monday, September 9, 2024

Epidemiology and Disease Control Division

SITUATION REPORT ON DENGUE IN NEPAL-2024

1-Jan to 9-Sep

Reported Dengue Cases

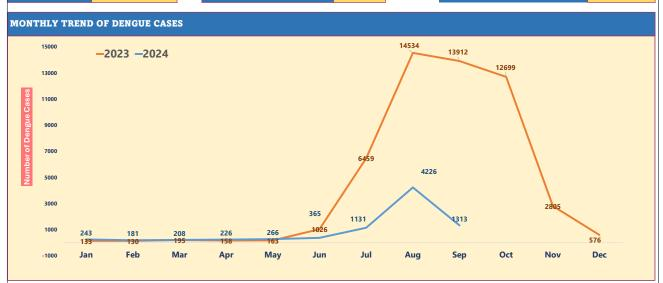
8159

Verified Deaths*

5

Affected Districts

75



DENG	UE CASES BY PROVI	NCE		TO	P TEN DISTRIC	TS
Province	No. of Dengue Cases	% of National Burden	Case per 100,000 population	District	No. of Dengue Cases	% of National Burden
коѕні	944	11.6%	19.0	407 TANAHU	1306	16.0%
MADHESH	140	1.7%	2.3	405 KASKI	1040	12.7%
BAGMATI	2074	25.4%	33.2	410 PARBAT	749	9.2%
GANDAKI	3863	47.3%	160.0	306 KATHMANDU	687	8.4%
LUMBINI	556	6.8%	10.8	313 CHITAWAN	589	7.2%
KARNALI	118	1.4%	7.0	401 GORKHA	293	3.6%
SUDUR PASHCHIM	464	5.7%	17.4	111 JHAPA	181	2.2%
CONTACT US	<u></u>	Email: ewarsedcd	l@gmail.com	708 KAILALI	171	2.1%
Government of Nepal Ministry of Health and Population Epidemiology and Disease Control Division		Web: www.edcd.g	gov.np	308 LALITPUR	166	2.0%
Teku, Kathmandu	r .	Phone: 014255796	3	312 MAKWANPUR	143	1.8%

डेंगीबाट बच्न लामखुट्टेको टोकाईबाट जोगिऔ, व्यक्तिगत सुरक्षाका उपायहरू अपनाओं!!



बच्न -

- पानी जम्मा गरि राखिएका पानीको ट्यांकी, ड्रम, गाग्री, बाट्टीनलाई लामखुट्टे छिर्न नपाउने गरी राम्रोसंग छोपेर राखनुहोस्।
- 🖲 आपनो घर वस्पर, कार्यस्थल र सार्वजनिक स्थानहरूमा फालिएका काम नलाग्ने भाँडाकुँडा, सिसी, बोतल, टिनका बहा, प्लास्टिकजन्य वस्तुहरू तथा पानी जम्न सवने अन्य भाँडा तथा समाग्रीहरूलाई पानी नजम्ने गरी व्यवस्थापन गर्नुहोस् ।
- े **छाना तथ अन्य स्थानमा जथाभावी फालिएका सवारी साधनका** टायरहरुटााई पानी जम्न नपाउने गरि छोपेर राखनुहोस् **वा** आकाशे पानीको पहुँचबाट टाढा राखनुहोस् ।
- घर बाहिर वा भित्र राखिएका फूलका गमला वा गमला मुनिका प्लेटहरुमा जमेको पानी कमितमा ह्माको एक पटक फालेर गमला तथा प्लेटलाई रामोसँग सफा गर्नुहोस् ।
- बिहान, दिउँसो, राती जुनसुकै बेला सुत्दा पिन झूलको प्रयोग गर्नुहोस्।
- 🤋 घर भित्र लामखुट्टे छिर्न नदिन सम्भव भएसम्म इयाल तथा ढोकाहरूमा सानो प्वाल भएको जाली प्रयोग गर्नुहोस् ।
- 🗟 पुरा शरीर ढावने तथा लामो बाहुला भएका लुगा लगाउनुहोस् ।
- 🔊 **शरीरको खुल्ला भागमा** लामखुट्टे भगाउने मलम (Repellent) को प्रयोग गर्नुहोस् ।

Mathematical Math		DISTRICT	AND MONTH W	ISE D	ISTR	RIBU	10IT	N OF	DEN	IGUI	E CA	SES	(202	24)		
1	SN	PROVINCE	DISTRICT	JAN*	FEB*	MAR*	APR*	MAY*	JUN*	JUL*	AUG*	SEP*	ост	NOV	DEC	TOTAL
Selection Monice Selection	1	KOSHI PROVINCE	TAPLEJUNG	0	0	0	0	1	0	1	2	0	0	0	0	4
Control Cont	2	KOSHI PROVINCE	SANKHUWASABHA	3	8	6	6	4	5	27	32	16	0	0	0	107
Non-record Notarian Notarian	3	KOSHI PROVINCE	SOLUKHUMBU	2	0	0	0	1	0	1	1	1	0	0	0	6
Part Memoria Part	4	KOSHI PROVINCE	OKHALDHUNGA	5	16	6	3	7	8	14	22	5	0	0	0	86
Personal Content	5	KOSHI PROVINCE	KHOTANG	1	0	1	1	1	6	5	8	4	0	0	0	27
1	6	KOSHI PROVINCE	BHOJPUR	4	4	2	4	9	16	23	41	19	0	0	0	122
2019 PROVINCE PROJECTION 0 1 1 0 0 0 0 0 0 0	7	KOSHI PROVINCE	DHANKUTA	2	5	5	1	2	29	15	17	8	0	0	0	84
1988 MARCH	8	KOSHI PROVINCE	TERHATHUM	0	0	0	0	2	10	13	6	0	0	0	0	31
11 MERINDEC MARCH MERINDEC MERINDE	9	KOSHI PROVINCE	PANCHTHAR	0	1	1	0	2	0	4	14	7	0	0	0	29
12 COLON PROMOME MORNAME MOR	10		ILAM	8	3	3	4	2	11	6	3	3	0	0	0	43
14 SQUAR PROVINCE SQUAR PART 1	11	KOSHI PROVINCE	JHAPA	22	17	11	10	44	15	10	38	14	0	0	0	181
Marches Propriety	12				1	2	1		2	5	54	22	0	0	0	
MACHIGNAM PROPRIES STATES	13		11111		3	2	4		4	11	36	17	0	0	0	85
15 MADMINISH PROVINCE GAPMA 1 0 0 0 0 0 0 0 0 0	14		UDAYAPUR										0	0		
Second Management																
17 MARICISES PROVINCE MARIOTANE 0 0 0 0 0 0 0 0 0					0	0				0	10		0	0		
19 MADRICUNT MATERIAL 10 0 0 0 0 0 0 0 0					-						_		-	-		
19 MARCIES PROVINCE SALAME 0 0 0 0 0 0 0 0 0				-	-						_		-	-	_	
20 MADMISTER PROPONCE MAJAN 2 2 1 4 5 2 2 5 9 0 0 0 22					-			-			-	_	_		_	
2				-		-							_	-		
22 MAGMEST PROVINCE PASSA 2	20				_		4						0			
2	21										9		0	0	_	
24 MAGMATH PROVINCE STORPHYLACION 1 10 22 2 1 0 3 4 5 0 0 0 77	22		PARSA													
AMAMAR PROPONCE SAMONA			DOLAKUA													
ABMARAT PROPRINCE									-					-		
AMMAND PROVINCE MONAMORY 4 0 2 0 0 0 0 0 0 0 0																
271 BARMATH PROVINCE NATIMARDIU 16 7 16 17 16 17 16 17 16 17 16 17 16 17 16 17 16 17 16 17 16 17 16 17 16 17 16 17 16 17 16 17 16 17 17					-						_		-	-		
A CAMARI PROVONCE BRAYTAPUR 16 7 7 14 15 27 17 18 18 18 18 18 18 1					-						_		-	-	_	
ABMAN TROVINCE											_		_		_	
MAMANT PROVINCE													_	_		
31 MARAMAT PROVINCE SAMICHARP 2 2 0 0 1 11 3 6 7 0 0 0 2 13 13 14 14 15 15 15 15 15 15																
ABAMANT PROVINCE													-			
BASAMAT INFOVINCE SIGNIFICAL 2 3 1 1 0 0 3 5 12 4 0 0 0 0 14 BASAMAT INFOVINCE CHITAVIAN 10 10 11 12 2 5 6 7 11 13 13 0 0 0 0 14 BASAMAT INFOVINCE CHITAVIAN 10 10 11 12 2 16 7 11 13 13 0 0 0 0 14 TOTAL REMARKET CHITAVIAN 10 10 11 12 2 16 7 11 13 0 0 0 0 0 0 14 BASAMAT INFOVINCE CORRELA 12 10 1 1 10 0 1 10 11 10 0					_	_					_		-	-	_	
MARCHANT PROVINCE													_			
BASAMAT HOVINGE CHITAMAR 10 10 11 25 16 7 114 21 60 0 0 0 0 180					-								_	-		
STANDAMPROVINCE COMMA													_			
Section Sect	35		CHITAWAN													
37 GANDAR PROVINCE MANANG 0 0 0 0 0 0 0 0 0	26		CORKHA													
ANDARD PROVINCE MOSTANG 0 0 0 0 0 0 0 0 0													_		_	
39 GANDARD PROVINCE				-		-							_	-		
ANDER PROVINCE LAMING 10 0 1 4 9 9 66 695 314 0 0 0 0 189 44 GANDAR PROVINCE TAMANU 9 0 0 7 7 7 4 4 9 26 68 695 314 0 0 0 0 0 89 44 GANDAR PROVINCE TAMANU 9 0 0 2 1 11 17 9 224 83 311 0 0 0 0 0 189 45 GANDAR PROVINCE SYANGLA 5 5 5 3 3 1 1 4 1 32 91 13 0 0 0 0 0 189 46 GANDAR PROVINCE SYANGLA 5 5 5 3 3 1 1 4 1 32 91 1 0 0 0 0 0 177 46 GANDAR PROVINCE SYANGLA 5 5 5 3 3 1 1 4 1 3 19 17 7 20 0 0 0 0 0 177 46 GANDAR PROVINCE BAGUNG 0 0 2 1 1 2 0 3 1 1 0 0 0 0 0 0 1 17 47 ULMANN PROVINCE BAGUNG 0 0 2 1 1 1 0 0 1 1 1 0 0 0 0 0 0 0 0 0																1
ANDERS PROVINCE ANDERS PROVINCE TAMANU ANDERS PROVINCE TAMANU ANDERS PROVINCE TAMANU ANDERS PROVINCE ANDERS PROVINCE ANDERS PROVINCE ANDERS PROVINCE ANDERS PROVINCE ANDERS PROVINCE TYPICAL ANDERS PROVINCE ANDERS ANDERS PROVINCE				-									-	-		
ANDARD PROVINCE ANAMAND ASSISTANCE ANAMAND ASSISTANCE ANAMAND ASSISTANCE ANAMAND PROVINCE ANAMAND PROVINCE SYMGLA 5																
44 GANDARP PROVINCE SYNKIGIA 5		GANDAKI PROVINCE	LAMJUNG			_					_		-	-	_	
44 GANDARG PROVINCE SYANGLA S S S S S S S S S	41			10	0	0	7	7	4	20	31	10	0	0	0	89
46 GANDAGE PROVINCE BAGLING 0 2 1 1 2 3 22 60 99 0 0 0 0 749 **TOTAL (CANDAIN)** **TOTAL (C	41 42	GANDAKI PROVINCE	TANAHU	10 9	0	0 2	7	7	4 9	20 274	31 853	10 131	0	0	0	89 1306
SANDAM PROVINCE SACLUNG 0	41 42 43	GANDAKI PROVINCE GANDAKI PROVINCE	TANAHU NAWALPARASI EAST	10 9 6	0 0 3	0 2 4	7 11 3	7 17 4	4 9 3	20 274 11	31 853 29	10 131 13	0 0	0 0	0 0	89 1306 76
TOTAL CAMADANI) TOTAL CAMADANI TOTAL CAM	41 42 43 44	GANDAKI PROVINCE GANDAKI PROVINCE GANDAKI PROVINCE	TANAHU NAWALPARASI EAST SYANGJA	10 9 6 5	0 0 3 5	0 2 4 3	7 11 3 1	7 17 4 4	4 9 3 3	20 274 11 19	31 853 29 77	10 131 13 20	0 0 0	0 0 0	0 0 0	89 1306 76 137
48 LUMBIN PROVINCE ROLPA 0 0 0 1 0 0 1 0 0 1 1 0 0 0 1 1 0 0 0 0 1 1 0 0 0 0 1 1 1 0 0 0 0 0 1 1 0 0 0 0 1 1 1 0 0 0 0 0 1 1 1 1 0 0 0 0 0 1 1 1 1 1 0 0 0 0 0 0 1 1 1 1 1 0 0 0 0 0 0 1	41 42 43 44 45	GANDAKI PROVINCE GANDAKI PROVINCE GANDAKI PROVINCE GANDAKI PROVINCE	TANAHU NAWALPARASI EAST SYANGJA PARBAT	10 9 6 5	0 0 3 5	0 2 4 3 2	7 11 3 1	7 17 4 4 2	4 9 3 3 3	20 274 11 19 22	31 853 29 77 620	10 131 13 20 98	0 0 0 0 0	0 0 0 0 0	0 0 0 0	89 1306 76 137 749
A	41 42 43 44 45	GANDAKI PROVINCE GANDAKI PROVINCE GANDAKI PROVINCE GANDAKI PROVINCE GANDAKI PROVINCE	TANAHU NAWALPARASI EAST SYANGJA PARBAT	10 9 6 5 1	0 0 3 5 0 2	0 2 4 3 2 4	7 11 3 1 1	7 17 4 4 2 2	4 9 3 3 3 1	20 274 11 19 22 12	31 853 29 77 620 57	10 131 13 20 98 21	0 0 0 0 0 0 0	0 0 0 0 0 0	0 0 0 0 0 0	89 1306 76 137 749
49 LUMBINI PROVINCE	41 42 43 44 45 46	GANDAKI PROVINCE GANDAKI PROVINCE GANDAKI PROVINCE GANDAKI PROVINCE GANDAKI PROVINCE TOTAL (GANDAKI)	TANAHU NAWALPARASI EAST SYANGJA PARBAT BAGLUNG	10 9 6 5 1 0	0 0 3 5 0 2	0 2 4 3 2 4	7 11 3 1 1 0	7 17 4 4 2 2 2	4 9 3 3 3 1 46	20 274 11 19 22 12 487	31 853 29 77 620 57 2497	10 131 13 20 98 21 663	0 0 0 0 0 0 0	0 0 0 0 0 0 0	0 0 0 0 0	89 1306 76 137 749 99
ST	41 42 43 44 45 46	GANDAKI PROVINCE GANDAKI PROVINCE GANDAKI PROVINCE GANDAKI PROVINCE GANDAKI PROVINCE TOTAL (GANDAKI) LUMBINI PROVINCE	TANAHU NAWALPARASI EAST SYANGIA PARBAT BAGLUNG RUKUM EAST	10 9 6 5 1 0 67	0 0 3 5 0 2 14	0 2 4 3 2 4 18	7 11 3 1 1 0 28	7 17 4 4 2 2 2 43	4 9 3 3 3 1 46 1	20 274 11 19 22 12 487	31 853 29 77 620 57 2497	10 131 13 20 98 21 663	0 0 0 0 0 0 0 0 0 0 0	0 0 0 0 0 0 0 0 0 0	0 0 0 0 0 0 0 0 0 0 0 0 0 0 0 0 0 0 0 0	89 1306 76 137 749 99 3863
S2 LUMBINI PROVINCE PALPA	41 42 43 44 45 46 47 48	GANDAKI PROVINCE GANDAKI PROVINCE GANDAKI PROVINCE GANDAKI PROVINCE GANDAKI PROVINCE TOTAL (GANDAKI) LUMBINI PROVINCE LUMBINI PROVINCE	TANAHU NAWALPARASI EAST SYANGIA PARBAT BAGLUNG RUKUM EAST ROLPA	10 9 6 5 1 0 67 0	0 0 3 5 0 2 14 0	0 2 4 3 2 4 18 1	7 11 3 1 1 0 28 0	7 17 4 4 2 2 2 43 0	4 9 3 3 3 1 46 1	20 274 11 19 22 12 487 0	31 853 29 77 620 57 2497 1	10 131 13 20 98 21 663 1	0 0 0 0 0 0	0 0 0 0 0 0 0 0 0 0 0 0 0 0 0 0 0 0 0 0	0 0 0 0 0 0 0 0 0 0 0 0 0 0 0 0 0 0 0 0	89 1306 76 137 749 99 3883 4
S2 LUMBIN PROVINCE PAIDA 4 6 10 2 0 11 25 46 19 0 0 0 123	41 42 43 44 45 46 47 48 49	GANDAKI PROVINCE GANDAKI PROVINCE GANDAKI PROVINCE GANDAKI PROVINCE GANDAKI PROVINCE TOTAL (GANDAKI) LUMBINI PROVINCE LUMBINI PROVINCE LUMBINI PROVINCE	TANAHU NAWALPARASI EAST SYANGIA PARBAT BAGLUNG RUKUM EAST ROLPA PYUTHAN	10 9 6 5 1 0 67 0	0 0 3 5 0 2 14 0	0 2 4 3 2 4 18 1 1	7 11 3 1 1 0 28 0 1	7 17 4 4 2 2 2 43 0	4 9 3 3 3 1 1 46 1 1 1 1	20 274 11 19 22 12 487 0	31 853 29 77 620 57 2497 1 12	10 131 13 20 98 21 663 1	0 0 0 0 0 0 0 0 0 0 0 0 0 0 0 0 0 0 0 0	0 0 0 0 0 0	0 0 0 0 0 0	89 1306 76 137 749 99 3863 4 18
STATE STAT	41 42 43 44 45 46 47 48 49 50	GANDAKI PROVINCE GANDAKI PROVINCE GANDAKI PROVINCE GANDAKI PROVINCE GANDAKI PROVINCE TOTAL (GANDAKI) LUMBINI PROVINCE LUMBINI PROVINCE LUMBINI PROVINCE LUMBINI PROVINCE	TANAHU NAWALPARASI EAST SYANGJA PARBAT BAGLUNG RUKUM EAST ROLPA PYUTHAN GULMI	10 9 6 5 1 0 67 0 0	0 0 3 5 0 2 14 0 0	0 2 4 3 2 4 18 1 1	7 11 3 1 1 0 28 0 1 1	7 17 4 4 2 2 2 43 0 0	4 9 3 3 3 1 46 1 1 1 1 3	20 274 11 19 22 12 487 0 2 0	31 853 29 77 620 57 2497 1 12 9	10 131 13 20 98 21 663 1 1 1	0 0 0 0 0 0	0 0 0 0 0 0 0	0 0 0 0 0 0	89 1306 76 137 749 99 3863 4 18
S4 LUMBINI PROVINCE RUPANDEH 3 8 6 9 2 2 12 28 16 0 0 0 0 86	41 42 43 44 45 46 47 48 49 50	GANDAKI PROVINCE GANDAKI PROVINCE GANDAKI PROVINCE GANDAKI PROVINCE TOTAL (GANDAKI) LUMBINI PROVINCE LUMBINI PROVINCE LUMBINI PROVINCE LUMBINI PROVINCE LUMBINI PROVINCE LUMBINI PROVINCE	TANAHU NAWALPARASI EAST SYANGJA PARBAT BAGLUNG RUKUM EAST ROLPA PYUTHAN GULMI ARGHAKHANCHI	10 9 6 5 1 0 67 0 0 0 3	0 0 3 5 0 2 14 0 0 0	0 2 4 3 2 4 18 1 1 1 2 2	7 11 3 1 1 0 28 0 1 1 1 2	7 17 4 4 2 2 2 43 0 0 0 3 6	4 9 3 3 3 1 46 1 1 1 1 3	20 274 11 19 22 12 487 0 2 0 4	31 853 29 77 620 57 2497 1 12 9 23 41	10 131 13 20 98 21 663 1 1 1 5	0 0 0 0 0 0 0	0 0 0 0 0 0 0	0 0 0 0 0 0 0	89 1306 76 137 749 99 3003 4 18 13 48
SS LUMBINI PROVINCE	41 42 43 44 45 46 47 48 49 50 51	GANDAKI PROVINCE GANDAKI PROVINCE GANDAKI PROVINCE GANDAKI PROVINCE GANDAKI PROVINCE TOTAL (GANDAKI) LUMBINI PROVINCE	TANAHU NAWALPARASI EAST SYANGJA PARBAT BAGLUNG RUKUM EAST ROLPA PYUTHAN GULMI ARGHAKHANCHI PALPA	10 9 6 5 1 0 67 0 0 0 0 3 0	0 0 3 5 0 2 14 0 0 0 3 1 1 6	0 2 4 3 2 4 18 1 1 1 2 2	7 111 3 1 1 0 28 0 1 1 1 2 2	7 17 4 4 2 2 43 0 0 0 0 3 6	4 9 3 3 3 1 1 46 1 1 1 1 3 9 9 1 1 1	20 274 11 19 22 12 487 0 2 0 4 9	31 853 29 77 620 57 2497 1 12 9 23 41	10 131 13 20 98 21 663 1 1 1 5 5	0 0 0 0 0 0 0 0	0 0 0 0 0 0 0 0 0	0 0 0 0 0 0 0 0 0 0	89 1306 76 137 749 99 3863 4 18 13 48 75
ST LUMBINI PROVINCE BANKE 0 0 1 4 1 1 5 7 2 0 0 0 21	41 42 43 44 45 46 47 48 49 50 51 52 53	GANDAKI PROVINCE GANDAKI PROVINCE GANDAKI PROVINCE GANDAKI PROVINCE GANDAKI PROVINCE UMBINI PROVINCE LUMBINI PROVINCE	TANAHU NAWALPARASI EAST SYANGJA PARBAT BAGLUNG RUKUM EAST ROLPA PYUTHAN GULMI ARGHAKHANCHI PALPA NAWALPARASI WEST	10 9 6 5 1 0 6 6 7 0 0 0 0 3 0 4	0 0 3 5 0 2 14 0 0 0 0 3 1 6	0 2 4 3 2 4 18 1 1 1 2 2 10 2	7 111 3 1 1 0 28 0 1 1 1 2 2 2	7 17 4 4 2 2 43 0 0 0 0 3 6	4 9 3 3 3 1 46 1 1 1 3 9 1 1 1 1	20 274 11 19 22 12 487 0 2 0 4 9 25 4	31 853 29 77 620 57 2497 1 12 9 23 41 46 8	10 131 13 20 98 21 663 1 1 5 19 3	0 0 0 0 0 0 0 0 0 0	0 0 0 0 0 0 0 0 0 0	0 0 0 0 0 0 0 0 0 0 0	89 1306 76 137 749 99 3863 4 18 13 48 75 123
SS LUMBINI PROVINCE BARDIYA 0 0 0 1 7 2 3 6 3 0 0 0 22	41 42 43 44 45 46 47 48 49 50 51 52 53 54	GANDAKI PROVINCE GANDAKI PROVINCE GANDAKI PROVINCE GANDAKI PROVINCE GANDAKI PROVINCE TOTAL (GANDAKI) LUMBINI PROVINCE	TANAHU NAWALPARASI EAST SYANGJA PARBAT BAGLUNG RUKUM EAST ROLPA PYUTHAN GULMI ARGHAKHANCHI PALPA NAWALPARASI WEST RUPANDEHI	10 9 6 5 1 0 6 6 7 0 0 0 0 3 0 4 1 1	0 0 3 5 0 2 14 0 0 0 3 1 6	0 2 4 3 2 4 18 1 1 1 2 2 10 2	7 111 3 1 1 0 28 0 1 1 1 2 2 2 2	7 17 4 4 2 2 2 43 0 0 0 0 0 0 0 0 2	4 9 3 3 3 3 1 1 46 1 1 1 1 3 9 11 1 1 2 2	20 274 11 19 22 12 487 0 2 0 4 9 25 4	31 853 29 77 620 57 2497 1 12 9 23 41 46 8	10 131 13 20 98 21 663 1 1 5 19 3 16	0 0 0 0 0 0 0 0 0 0 0	0 0 0 0 0 0 0 0 0 0 0 0	0 0 0 0 0 0 0 0 0 0 0 0	89 1306 76 137 749 99 3863 4 18 13 48 75 123 19 86
TOTAL (LUMBINI)	41 42 43 44 45 46 47 48 49 50 51 52 53 54	GANDAKI PROVINCE GANDAKI PROVINCE GANDAKI PROVINCE GANDAKI PROVINCE GANDAKI PROVINCE TOTAL (GANDAKI) LUMBINI PROVINCE	TANAHU NAWALPARASI EAST SYANGJA PARBAT BAGLUNG RUKUM EAST ROLPA PYUTHAN GULMI ARGHAKHANCHI PALPA NAWALPARASI WEST RUPANDEHI KAPILBASTU	10 9 6 5 1 0 6 7 0 0 0 0 3 0 4 1 1 3 6	0 0 3 5 0 2 14 0 0 0 3 1 6 0	0 2 4 3 2 4 18 1 1 1 2 2 10 2	7 11 3 1 1 0 28 0 1 1 1 2 2 2 2 0 9	7 17 4 4 2 2 43 0 0 0 3 6 0 0	4 9 3 3 3 3 1 1 46 1 1 1 1 3 9 11 1 1 2 0 0	20 274 11 19 22 12 487 0 2 0 4 9 25 4 12 0	31 853 29 77 620 57 2497 1 12 9 23 41 46 8 28	10 131 13 20 98 21 663 1 1 1 5 5 19 3 16 2	0 0 0 0 0 0 0 0 0 0 0 0	0 0 0 0 0 0 0 0 0 0 0 0 0	0 0 0 0 0 0 0 0 0 0 0 0 0 0	89 1306 76 137 749 99 3863 4 18 13 48 75 123 19 86
S9 KARNALI PROVINCE	41 42 43 44 45 46 47 48 49 50 51 52 53 54 55	GANDAKI PROVINCE GANDAKI PROVINCE GANDAKI PROVINCE GANDAKI PROVINCE GANDAKI PROVINCE TOTAL (GANDAKI) LUMBINI PROVINCE	TANAHU NAWALPARASI EAST SYANGJA PARBAT BAGLUNG RUKUM EAST ROLPA PYUTHAN GULMI ARGHAKHANCHI PALPA NAWALPARASI WEST RUPANDEHI KAPILBASTU DANG	10 9 6 5 1 0 0 0 0 0 3 0 4 1 1 3 6	0 0 3 5 0 2 14 0 0 0 3 1 6 0 8 2	0 2 4 3 2 4 18 1 1 1 2 2 10 2	7 11 3 1 1 0 28 0 1 1 1 2 2 2 2 0 9	7 17 4 4 2 2 43 0 0 0 0 0 0 0 0 0 0 0 0 0 4 4 0 0 0 0	4 9 3 3 3 1 1 1 1 1 3 9 11 1 1 2	20 274 11 19 22 12 487 0 2 0 4 9 25 4 12 0 11	31 853 29 77 620 57 2497 1 12 9 23 41 46 8 28 9	10 131 13 20 98 21 663 1 1 1 5 5 19 3 16 2	0 0 0 0 0 0 0 0 0 0 0 0 0 0	0 0 0 0 0 0 0 0 0 0 0 0 0 0 0	0 0 0 0 0 0 0 0 0 0 0 0 0 0 0 0 0 0 0	89 1306 76 137 749 99 3863 4 18 13 48 75 123 19 86 25
60 KARNALI PROVINCE MUGU 0 0 0 0 0 0 1 1 1 1 0 0 0 0 0 3 61 KARNALI PROVINCE HUMLA 0 0 0 0 0 0 0 0 0 0 0 0 0 0 0 0 0 0 0	41 42 43 44 45 46 47 48 49 50 51 52 53 54 55 56	GANDAKI PROVINCE GANDAKI PROVINCE GANDAKI PROVINCE GANDAKI PROVINCE GANDAKI PROVINCE UMBINI PROVINCE LUMBINI PROVINCE	TANAHU NAWALPARASI EAST SYANGJA PARRAT BAGLUNG RUKUM EAST ROLPA PYUTHAN GULMI ARGHAKHANCHI PALPA NAWALPARASI WEST RUPANDEHI KAPILBASTU DANG BANKE	10 9 6 5 1 0 0 0 3 0 4 1 1 3 6 3	0 0 0 3 5 0 2 14 0 0 0 3 1 6 0 8 2	0 2 4 3 2 4 18 1 1 1 2 2 10 2 6 2 1 1 1 1	7 111 3 1 1 0 28 0 1 1 1 2 2 2 0 9 4 2	7 17 4 4 2 2 43 0 0 0 0 3 6 0 0 0 2 2	4 9 3 3 3 3 1 1 1 1 3 9 1 1 1 2 0 0 8 1 1	20 274 11 19 22 12 487 0 2 0 4 9 25 4 12 0 11 15 16 17 18 18 18 18 18 18 18 18 18 18	31 853 29 77 620 57 2497 1 12 9 23 41 46 8 28 9 67	10 131 13 20 98 21 663 1 1 1 5 5 19 3 16 2	0 0 0 0 0 0 0 0 0 0 0 0 0 0 0 0 0 0 0	0 0 0 0 0 0 0 0 0 0 0 0 0 0 0 0 0 0 0	0 0 0 0 0 0 0 0 0 0 0 0 0 0 0 0 0 0 0	89 1306 76 137 749 99 3863 4 18 13 48 175 123 19 86 25 102 21
61 KARNALI PROVINCE HUMLA 0 0 0 0 0 0 0 0 0	41 42 43 44 45 46 47 48 49 50 51 52 53 54 55 56	GANDAKI PROVINCE GANDAKI PROVINCE GANDAKI PROVINCE GANDAKI PROVINCE GANDAKI PROVINCE TOTAL (GANDAKI) LUMBINI PROVINCE	TANAHU NAWALPARASI EAST SYANGJA PARBAT BAGLUNG RUKUM EAST ROLPA PYUTHAN GULMI ARGHAKHANCHI PALPA NAWALPARASI WEST RUPANDEHI KAPILBASTU DANG BANKE BARDIYA	10 9 6 5 1 0 0 0 0 3 0 4 1 1 3 6	0 0 0 3 5 0 2 14 0 0 0 0 3 1 6 0 8 2 4 0	0 2 4 3 2 4 18 1 1 1 2 2 10 2 6 2 1	7 111 3 1 0 28 0 1 1 1 2 2 2 2 0 9 4 2 4	7 17 4 4 2 2 43 0 0 0 0 3 6 0 0 0 2 2 1 7	4 9 3 3 3 1 1 46 1 1 1 1 3 9 111 1 2 0 8 1	20 274 111 19 22 12 487 0 2 0 4 9 25 4 12 0 111 5	31 853 29 77 620 57 2497 1 12 9 23 41 46 8 28 9 67 7	10 131 13 20 98 21 1 1 5 5 19 3 16 2 2 2	0 0 0 0 0 0 0 0 0 0 0 0 0 0 0 0 0 0 0	0 0 0 0 0 0 0 0 0 0 0 0 0 0 0 0 0 0 0	0 0 0 0 0 0 0 0 0 0 0 0 0 0 0 0 0 0 0	89 1306 76 137 749 99 3863 4 18 13 48 75 123 19 86 25 102 21
62 KARNALI PROVINCE JUMLA 0 0 0 0 0 0 0 0 0 0 0 0 0 0 0 0 0 0 0	41 42 43 44 45 46 47 48 49 50 51 52 53 54 55 56 57	GANDAKI PROVINCE GANDAKI PROVINCE GANDAKI PROVINCE GANDAKI PROVINCE GANDAKI PROVINCE TOTAL (GANDAKI) LUMBINI PROVINCE	TANAHU NAWALPARASI EAST SYANGJA PARBAT BAGLUNG RUKUM EAST ROLPA PYUTHAN GULMI ARGHAKHANCHI PALPA NAWALPARASI WEST RUPANDEHI KAPILBASTU DANG BANKE BARDIYA	10 9 6 5 1 0 0 0 0 3 0 4 1 1 3 6 3 0 0	0 0 0 3 5 0 2 14 0 0 0 0 3 1 6 0 8 2 4 0	0 2 4 3 2 4 18 1 1 1 2 2 10 2 6 2 1 1	7 111 3 1 0 28 0 1 1 1 2 2 2 2 0 9 4 4 1 1 2 8	7 17 4 4 2 2 43 0 0 0 0 0 0 2 0 0 0 0 0 0 0 0 0 0 0 0	4 9 3 3 3 1 1 1 1 1 1 1 2 0 8 1 1 2	20 274 11 19 22 12 487 0 2 0 4 9 25 4 11 5 3 75	31 853 29 77 620 57 2497 1 12 9 23 41 46 8 28 9 67 7	10 131 13 20 98 21 1 663 1 1 1 5 5 19 3 16 2 2 2 2 2	0 0 0 0 0 0 0 0 0 0 0 0 0 0 0 0 0 0 0	0 0 0 0 0 0 0 0 0 0 0 0 0 0 0 0 0 0 0	0 0 0 0 0 0 0 0 0 0 0 0 0 0 0 0 0 0 0	89 1306 76 137 749 99 3863 4 18 13 48 75 123 19 86 25 102 21 22 556
63 KARNALI PROVINCE KALIKOT 0 0 0 1 0 0 1 0 0 0 10 1 0 0 0 0 12 64 KARNALI PROVINCE DAILEKH 0 0 0 0 1 1 2 1 1 1 4 1 0 0 0 0 0 10 65 KARNALI PROVINCE JAJARKOT 0 0 0 1 0 0 0 0 3 5 0 0 0 0 9 66 KARNALI PROVINCE RUKUM WEST 0 2 3 1 0 0 1 0 5 0 0 0 0 12 67 KARNALI PROVINCE SALYAN 0 0 0 1 1 1 1 1 1 5 0 0 0 0 0 12 68 KARNALI PROVINCE SALYAN 0 0 0 0 1 1 1 1 1 1 5 0 0 0 0 0 9 68 KARNALI PROVINCE SURKHET 0 0 0 2 0 0 1 1 9 37 9 0 0 0 0 58 TOTAL (KARNALI) 69 SUDUR PASHCHIM PROVINCE BAJHANG 0 0 0 1 1 1 1 1 1 1 0 0 0 0 0 23 70 SUDUR PASHCHIM PROVINCE BAJHANG 0 0 0 1 1 1 1 1 1 1 0 0 0 0 0 23 71 SUDUR PASHCHIM PROVINCE BAJHANG 0 0 0 1 1 1 1 1 1 1 1 0 0 0 0 0 29 72 SUDUR PASHCHIM PROVINCE BAJHANG 0 0 0 1 1 7 6 5 7 3 0 0 0 0 29 73 SUDUR PASHCHIM PROVINCE BAJHANG 0 0 0 1 1 7 6 5 7 3 0 0 0 0 29 74 SUDUR PASHCHIM PROVINCE BAJHANG 0 0 0 0 1 1 7 6 5 7 3 0 0 0 0 0 29 75 SUDUR PASHCHIM PROVINCE BAJHANG 0 0 0 0 1 1 7 6 5 7 3 0 0 0 0 0 33 76 SUDUR PASHCHIM PROVINCE BAJHANG 0 0 0 1 1 7 6 5 7 3 0 0 0 0 0 1 33 76 SUDUR PASHCHIM PROVINCE BAJHANG 0 0 0 1 1 7 6 5 7 3 0 0 0 0 0 1 33 77 SUDUR PASHCHIM PROVINCE BAJHANG 0 0 0 1 1 7 6 5 5 7 3 0 0 0 0 0 1 33 76 SUDUR PASHCHIM PROVINCE DARCHULA 0 0 0 1 1 0 2 2 2 3 7 7 0 0 0 0 0 0 15 77 SUDUR PASHCHIM PROVINCE DARCHURA 0 0 0 1 1 0 2 2 2 3 7 7 0 0 0 0 0 0 15 77 SUDUR PASHCHIM PROVINCE DARCHURA 0 0 0 1 1 0 12 2 9 9 16 20 4 0 0 0 0 73 76 SUDUR PASHCHIM PROVINCE KAILALI 1 1 9 7 12 7 14 23 75 23 0 0 0 0 171 77 SUDUR PASHCHIM PROVINCE KAILALI 1 1 9 7 5 4 0 0 9 19 4 0 0 0 0 58 TOTAL (SUDUR PASHCHIM PROVINCE KAILALI 1 1 9 7 5 4 0 0 9 19 4 0 0 0 0 58 TOTAL (SUDUR PASHCHIM PROVINCE KAILALI 1 1 9 7 5 4 0 0 9 19 4 0 0 0 0 58	41 42 43 44 45 46 47 48 49 50 51 52 53 54 55 56 57 58	GANDAKI PROVINCE GANDAKI PROVINCE GANDAKI PROVINCE GANDAKI PROVINCE GANDAKI PROVINCE GANDAKI PROVINCE LUMBINI PROVINCE KARNALI PROVINCE KARNALI PROVINCE	TANAHU NAWALPARASI EAST SYANGJA PARRAT BAGLUNG RUKUM EAST ROLPA PYUTHAN GULMI ARGHAKHANCHI PALPA NAWALPARASI WEST RUPANDEHI KAPILBASTU DANG BANKE BARDIYA DOLPA MUGU	10 9 6 5 1 0 0 0 0 4 1 1 3 6 6 3 0 0 0 0	0 0 0 3 5 0 2 14 0 0 0 0 3 3 1 1 6 0 0 8 2 4 0 0 0 0 0 0 0 0 0 0 0 0 0 0 0 0 0 0	0 2 4 3 2 4 18 1 1 1 1 2 2 10 2 6 2 1 1 1 0 0 0 0 0 0 0 0 0 0 0 0 0 0 0 0	7 111 3 1 0 28 0 1 1 1 2 2 2 2 2 0 9 4 2 4 1 1 2 0 9 0 0 0 0 0 0 0 0 0 0 0 0 0 0 0 0 0	7 17 4 4 2 2 2 2 3 0 0 0 3 6 0 0 2 0 0 4 1 1 7 7 7 7 8 9 9 0 0 0 0 0 0 0 0 0 0 0 0 0 0 0 0 0	4 9 3 3 3 1 46 1 1 1 3 9 111 1 2 0 8 1 1	20 274 11 19 22 12 487 0 2 0 4 4 9 25 4 11 5 3 75 0	31 853 29 77 620 57 2497 1 12 9 23 41 46 8 28 9 67 7 6 6 29 7	10 131 13 20 98 21 1 1 1 1 5 5 19 3 16 2 2 2 2 3 60 0 0 0	0 0 0 0 0 0 0 0 0 0 0 0 0 0 0 0 0 0 0	0 0 0 0 0 0 0 0 0 0 0 0 0 0 0 0 0 0 0	0 0 0 0 0 0 0 0 0 0 0 0 0 0 0 0 0 0 0	89 1306 76 137 749 99 3863 4 18 13 48 175 123 19 86 25 102 21 22 356 3
64 KARNALI PROVINCE DAILEKH 0 0 0 0 1 2 1 1 1 4 1 0 0 0 0 10 10 65 KARNALI PROVINCE JAJARKOT 0 0 0 1 0 0 0 0 0 0 3 5 0 0 0 0 9 9 6 6 KARNALI PROVINCE RIKKUM WEST 0 2 3 1 0 0 1 0 0 5 0 0 0 0 12 0 0 0 12 0 0 0 1 1 1 1 1 1 1	41 42 43 44 45 46 47 48 49 50 51 52 53 54 55 56 57 58	GANDAKI PROVINCE GANDAKI PROVINCE GANDAKI PROVINCE GANDAKI PROVINCE GANDAKI PROVINCE GANDAKI PROVINCE LUMBINI PROVINCE KARNALI PROVINCE KARNALI PROVINCE	TANAHU NAWALPARASI EAST SYANGJA PARRAT BAGLUNG RUKUM EAST ROLPA PYUTHAN GULMI ARGHAKHANCHI PALPA NAWALPARASI WEST RUPANDEHI KAPILBASTU DANG BANKE BARDIYA DOLPA MUGU HUMLA	10 9 6 5 1 0 0 0 0 3 0 4 1 3 6 3 0 0 0 0 0 0 0 0 0 0 0 0 0	0 0 0 3 5 0 2 14 0 0 0 0 3 3 1 1 6 0 0 8 2 4 0 0 0 0 0 0 0 0 0 0 0 0 0 0 0 0 0 0	0 2 4 3 2 4 18 1 1 1 1 2 2 10 2 6 2 1 1 1 0 0 0 0 0 0 0 0 0 0 0 0 0 0 0 0	7 111 3 1 0 28 0 1 1 1 2 2 2 2 2 0 9 4 2 4 1 1 2 0 9 0 0 0 0 0 0 0 0 0 0 0 0 0 0 0 0 0	7 17 4 4 2 2 2 2 3 0 0 0 3 6 0 0 2 0 0 4 1 1 7 7 7 7 8 9 9 0 0 0 0 0 0 0 0 0 0 0 0 0 0 0 0 0	4 9 3 3 3 1 46 1 1 1 3 9 111 1 2 0 8 1 1	20 274 11 19 22 12 487 0 2 0 4 4 9 25 4 11 5 3 75 0	31 853 29 77 620 57 2497 1 12 9 23 41 46 8 28 9 67 7 6 6 29 7	10 131 13 20 98 21 1 1 1 1 5 5 19 3 16 2 2 2 2 3 60 0 0 0	0 0 0 0 0 0 0 0 0 0 0 0 0 0 0 0 0 0 0	0 0 0 0 0 0 0 0 0 0 0 0 0 0 0 0 0 0 0	0 0 0 0 0 0 0 0 0 0 0 0 0 0 0 0 0 0 0	89 1306 76 137 749 99 3863 4 18 13 48 75 123 19 86 25 102 21 22 566 3 3 0
65 KARNALI PROVINCE JAJARKOT 0 0 1 1 0 0 0 0 3 5 0 0 0 9 66 KARNALI PROVINCE RUKUM WEST 0 2 3 1 0 1 0 5 0 0 0 0 12 67 KARNALI PROVINCE SALYAN 0 0 0 0 1 1 1 1 1 5 0 0 0 0 0 9 68 KARNALI PROVINCE SURKHET 0 0 2 0 0 1 9 37 9 0 0 0 58 TOTAL (KARNALI PROVINCE BAJHANG 0 0 0 1 1 1 1 1 1 1 0 0 0 0 0 1 1 1 1	41 42 43 44 45 46 47 48 49 50 51 52 53 54 55 56 57 58	GANDAKI PROVINCE GANDAKI PROVINCE GANDAKI PROVINCE GANDAKI PROVINCE GANDAKI PROVINCE GANDAKI PROVINCE TOTAL (GANDAKI) LUMBINI PROVINCE KARNALI PROVINCE KARNALI PROVINCE KARNALI PROVINCE KARNALI PROVINCE	TANAHU NAWALPARASI EAST SYANGJA PARBAT BAGLUNG RUKUM EAST ROLPA PYUTHAN GULMI ARGHAKHANCHI PALPA NAWALPARASI WEST RUPANDEHI KAPILBASTU DANG BANKE BARDIYA DOLPA MUGU HUMLA JUMLA	10 9 6 5 1 0 0 0 0 3 0 4 1 1 3 6 3 0 0 0 0 0 0 0 0 0 0 0 0 0	0 0 0 3 5 0 2 2 14 0 0 0 0 0 3 3 1 1 6 0 0 0 0 0 0 0 0 0 0 0 0 0 0 0 0 0	0 2 4 3 2 4 18 1 1 1 2 2 10 2 6 6 2 1 1 0 0 0 0 0 0 0 0 0 0 0 0 0 0 0 0 0	7 111 3 1 1 1 0 28 0 0 1 1 1 2 2 2 0 9 4 4 1 2 8 0 0 0 0 0 0 0 0 0 0 0 0 0 0 0 0 0 0	7 17 4 4 4 2 2 43 0 0 0 0 0 0 0 2 0 0 0 0 4 1 1 7 7 7 0 0 0 0 0 0 0 0 0 0 0 0 0 0 0	4 9 3 3 3 1 1 46 1 1 1 1 3 9 111 1 2 0 8 1 1 2 0 0 1 1 0 0 1 0 0 0 1 0 0 0 1 0 0 0 0	20 274 11 19 22 12 487 0 4 9 25 4 11 5 3 7 5 0	31 853 29 77 620 57 1 12 9 23 41 46 8 8 28 9 67 7 6	10 131 13 20 98 21 663 1 1 1 5 5 5 5 16 2 2 2 2 3 600 0 0 0 0 0 0 0 0 0 0 0 0 0 0 0 0 0	0 0 0 0 0 0 0 0 0 0 0 0 0 0 0 0 0 0 0	0 0 0 0 0 0 0 0 0 0 0 0 0 0 0 0 0 0 0	0 0 0 0 0 0 0 0 0 0 0 0 0 0 0 0 0 0 0	89 1306 76 137 749 99 3883 4 18 13 48 75 123 19 86 25 102 21 22 556 3 0 2
66 KARNALI PROVINCE RUKUM WEST 0 2 3 1 0 1 0 5 0 0 0 0 12 67 KARNALI PROVINCE SALYAN 0 0 0 0 1 1 1 1 1 1 5 0 0 0 0 0 9 68 KARNALI PROVINCE SURKET 0 0 0 2 0 0 1 9 37 9 0 0 0 0 58 TOTAL (KARNALI PROVINCE BAJURA 2 4 5 1 1 2 1 7 0 16 0 0 0 23 70 SUDUR PASHCHIM PROVINCE BAJHANG 0 0 0 1 1 1 1 1 1 1 0 0 0 0 0 23 71 SUDUR PASHCHIM PROVINCE BAJHANG 0 0 0 1 1 1 1 1 1 1 0 0 0 0 0 5 71 SUDUR PASHCHIM PROVINCE DARCHULA 0 0 0 0 1 1 7 6 5 7 3 0 0 0 0 29 72 SUDUR PASHCHIM PROVINCE BAJHANG 0 0 0 1 7 7 6 5 7 3 0 0 0 0 29 73 SUDUR PASHCHIM PROVINCE DARCHULA 0 0 0 0 1 7 6 5 7 3 0 0 0 0 29 74 SUDUR PASHCHIM PROVINCE DARCHULA 0 0 0 0 1 0 0 3 3 1 16 11 0 0 0 0 33 75 SUDUR PASHCHIM PROVINCE DARCHULA 0 0 0 1 0 0 2 2 2 3 7 0 0 0 0 0 15 74 SUDUR PASHCHIM PROVINCE DARCHURA 0 0 0 1 0 2 2 2 3 7 0 0 0 0 0 15 75 SUDUR PASHCHIM PROVINCE DARCHURA 0 0 0 1 0 2 2 2 3 7 0 0 0 0 0 57 76 SUDUR PASHCHIM PROVINCE ACHIAM 0 0 0 10 12 2 9 9 16 20 4 0 0 0 0 73 76 SUDUR PASHCHIM PROVINCE KAILALI 1 9 7 12 7 14 23 75 23 0 0 0 0 171 77 SUDUR PASHCHIM PROVINCE KAILALI 1 9 9 7 12 7 14 23 75 23 0 0 0 0 171 77 SUDUR PASHCHIM PROVINCE KAILALI 1 9 9 7 12 7 14 23 75 23 0 0 0 0 58 TOTAL (SUDUR PASHCHIM PROVINCE KANCHANPUR 6 4 7 5 4 0 9 19 19 4 0 0 0 0 58 TOTAL (SUDUR PASHCHIM) TOVINCE KANCHANPUR 6 4 7 5 4 0 9 19 19 4 0 0 0 0 58	41 42 43 44 45 46 47 48 49 50 51 52 53 54 55 56 67 60 61 62	GANDAKI PROVINCE GANDAKI PROVINCE GANDAKI PROVINCE GANDAKI PROVINCE GANDAKI PROVINCE GANDAKI PROVINCE LUMBINI PROVINCE KARNALI PROVINCE KARNALI PROVINCE KARNALI PROVINCE KARNALI PROVINCE	TANAHU NAWALPARASI EAST SYANGJA PARBAT BAGLUNG RUKUM EAST ROLPA PYUTHAN GULMI ARGHAKHANCHI PALPA NAWALPARASI WEST RUPANDEHI KAPILBASTU DANG BANKE BARDIYA DOLPA MUGU HUMLA JUMLA KALIKOT	10 9 6 5 1 0 0 0 0 0 4 1 3 6 3 0 0 0 0 0 0 0 0 0 0 0 0 0	0 0 0 3 5 0 0 2 2 14 0 0 0 0 3 3 1 1 6 0 0 0 8 8 9 0 0 0 0 0 0 0 0 0 0 0 0 0 0	0 2 4 3 2 4 11 1 1 2 2 6 6 2 1 1 0 0 0 0 0	7 111 3 1 1 1 1 0 28 0 0 1 1 1 2 2 2 2 2 2 4 4 1 2 8 9 0 0 0 0 0 0 0 0 0 0 0 0 0 0 0 0 0 0	7 17 4 4 2 2 2 43 0 0 0 0 0 2 2 0 0 0 0 2 2 0 0 0 0 0 0	4 9 3 3 3 1 1 4 4 1 1 1 1 1 2 0 8 8 1 1 2 4 0 0 0 0 0 0 0 0 0 0 0 0 0 0 0 0 0 0	20 274 11 19 22 12 487 0 4 4 9 9 2 5 4 11 5 3 75 0 0	31 853 29 77 620 57 1 12 9 23 41 46 8 8 9 67 7 6 2 57	10 131 13 20 98 21 663 1 1 1 5 5 5 5 16 2 2 2 2 3 600 0 0 0 0 0 0 0 0 0 0 0 0 0 0 0 0 0	0 0 0 0 0 0 0 0 0 0 0 0 0 0 0 0 0 0 0	0 0 0 0 0 0 0 0 0 0 0 0 0 0 0 0 0 0 0	0 0 0 0 0 0 0 0 0 0 0 0 0 0 0 0 0 0 0	89 1306 76 137 749 99 3863 4 18 13 48 75 123 19 86 25 102 21 22 566 3 3 0 2
67 KARNALI PROVINCE SALYAN 0 0 0 0 1 1 1 1 1 1 5 0 0 0 0 9 9 6 8 KARNALI PROVINCE SURKHET 0 0 0 2 0 0 0 1 9 37 9 0 0 0 0 58 TOTAL (KARNALI) 69 SUDUR PASHCHIM PROVINCE BAJURA 2 4 5 1 1 1 2 1 7 0 0 0 0 0 23 TO SUDUR PASHCHIM PROVINCE BAJHANG 0 0 0 1 1 1 1 1 1 1 0 0 0 0 0 2 TO SUDUR PASHCHIM PROVINCE BAJHANG 0 0 0 1 1 1 1 1 1 1 1 0 0 0 0 0 5 TOTAL (SUDUR PASHCHIM PROVINCE DARCHULA 0 0 0 0 1 1 7 6 5 7 3 0 0 0 0 29 TOTAL (SUDUR PASHCHIM PROVINCE DARCHULA 0 0 0 0 1 1 7 6 5 7 3 0 0 0 0 29 TOTAL (SUDUR PASHCHIM PROVINCE DARCHULA 0 0 0 1 1 0 2 2 3 3 7 0 0 0 0 15 TOTAL (SUDUR PASHCHIM PROVINCE DARCHUA 0 0 0 1 0 0 2 2 3 3 7 0 0 0 0 0 33 TOTAL (SUDUR PASHCHIM PROVINCE DARCHUA 0 0 0 1 0 2 2 2 3 7 7 0 0 0 0 0 0 15 TOTAL (SUDUR PASHCHIM PROVINCE DARCHUA 0 0 0 1 1 0 2 2 2 3 7 7 0 0 0 0 0 7 73 TOTAL (SUDUR PASHCHIM PROVINCE NACHUA 0 0 0 10 12 2 9 9 16 20 4 0 0 0 7 73 TOTAL (SUDUR PASHCHIM PROVINCE KANCHANPUR 6 4 7 5 4 0 9 19 4 0 0 0 5 SP TOTAL (SUDUR PASHCHIM PROVINCE KANCHANPUR 6 4 7 5 4 0 9 19 4 0 0 0 5 SP TOTAL (SUDUR PASHCHIM PROVINCE KANCHANPUR 6 4 7 5 4 0 9 19 4 0 0 0 5 SP TOTAL (SUDUR PASHCHIM PROVINCE KANCHANPUR 6 4 7 5 4 0 9 19 4 0 0 0 5 SP TOTAL (SUDUR PASHCHIM) TOTAL (NEPAL)	41 42 43 44 45 46 47 48 49 50 51 51 52 53 54 55 56 57 58 60 61 62 63 64	GANDAKI PROVINCE GANDAKI PROVINCE GANDAKI PROVINCE GANDAKI PROVINCE GANDAKI PROVINCE GANDAKI PROVINCE LUMBINI PROVINCE KARNALI PROVINCE	TANAHU NAWALPARASI EAST SYANGJA PARBAT BAGLUNG RUKUM EAST ROLPA PYUTHAN GULMI AARGHAKHANCHI PALPA NAWALPARASI WEST RUPANDEHI KAPILBASTU DANG BANKE BARDIYA DOLPA MUGU HUMILA JUMLA KALIKOT DAILEKH	10 9 6 5 1 0 0 0 0 4 1 3 6 6 3 0 0 0 0 0 0 0 0 0 0 0 0 0	0 0 0 3 5 0 0 0 0 0 0 8 8 2 4 4 0 0 0 0 0 0 0 0 0 0 0 0 0 0 0 0 0	0 2 4 3 2 4 1 1 1 1 1 2 2 1 0 0 0 0 0	7 111 3 1 1 1 1 0 0 1 1 1 2 2 2 2 0 9 9 4 2 4 1 0 0 0 0 0 0 0 0 0 0 0 0 0 0 0 0 0 0	7 117 4 4 2 2 2 43 0 0 0 0 0 2 0 0 4 1 1 7 2 0 0 0 0 0 0 0 0 0 0 0 0 0 0 0 0 0 0	4 9 3 3 3 3 1 1 1 1 1 1 1 2 2 0 0 8 8 1 1 2 2 40 0 0 0 0 0 0 0 0 0 1 1	20 274 11 19 22 12 497 0 2 0 4 9 25 4 11 5 3 75 0 0 1 1 0 0 1 1 1 1 1 1 1 1 1 1 1 1 1	31 853 29 77 620 57 1 12 9 23 41 46 8 8 28 9 67 7 6 2 57 7	10 131 13 20 98 21 1 1 1 5 5 19 3 16 2 2 2 3 6 6 6 7 7 8 9 8 9 8 9 8 9 9 9 9 9 9 9 9 9 9 9 9 9	0 0 0 0 0 0 0 0 0 0 0 0 0 0 0 0 0 0 0	0 0 0 0 0 0 0 0 0 0 0 0 0 0 0 0 0 0 0	0 0 0 0 0 0 0 0 0 0 0 0 0 0 0 0 0 0 0	89 1306 76 137 749 99 3863 4 18 13 48 175 123 19 86 25 102 21 22 21
68 KARNALI PROVINCE SURKHET 0 0 2 0 0 1 9 37 9 0 0 0 58 TOTAL (KARNALI) 69 SUDUR PASHCHIM PROVINCE BAJURA 2 4 5 1 1 1 2 1 7 0 0 0 0 0 23 70 SUDUR PASHCHIM PROVINCE BAJHANG 0 0 0 1 1 1 1 1 1 0 0 0 0 5 71 SUDUR PASHCHIM PROVINCE DARCHULA 0 0 0 0 1 7 7 6 5 7 3 0 0 0 0 29 72 SUDUR PASHCHIM PROVINCE BAJHANDI 0 0 0 0 1 1 7 7 6 5 7 3 0 0 0 0 29 73 SUDUR PASHCHIM PROVINCE BAJHADI 0 0 0 0 1 7 7 6 5 7 3 0 0 0 0 29 74 SUDUR PASHCHIM PROVINCE DARCHULA 0 0 0 0 1 0 2 2 2 3 7 7 0 0 0 0 15 75 SUDUR PASHCHIM PROVINCE DARCHULA 0 0 0 1 0 1 0 2 2 2 3 7 7 0 0 0 0 15 76 SUDUR PASHCHIM PROVINCE ACHHAM 0 0 0 10 12 2 9 16 20 4 0 0 0 5 73 77 SUDUR PASHCHIM PROVINCE KAILALI 1 9 7 7 12 7 14 23 75 23 0 0 0 171 77 SUDUR PASHCHIM PROVINCE KAILALI 1 9 7 5 4 0 9 19 4 0 0 0 5 88	41 42 43 44 45 46 47 48 49 50 51 52 53 54 55 56 57 58 60 61 62 63 64 65	GANDAKI PROVINCE GANDAKI PROVINCE GANDAKI PROVINCE GANDAKI PROVINCE GANDAKI PROVINCE GANDAKI PROVINCE TOTAL (GANDAKI) LUMBINI PROVINCE KARNALI PROVINCE	TANAHU NAWALPARASI EAST SYANGJA PARRAT BAGLUNG RUKUM EAST ROLPA PYUTHAN GULMI ARGHAKHANCHI PALPA NAWALPARASI WEST RUPANDEHI KAPILBASTU DANG BANKE BARDIYA DOLPA MUGU HUMLA JUMLA KALIKOT DAILEKH JAJARKOT	10 9 6 5 1 0 0 0 0 0 4 1 3 6 3 0 0 0 0 0 4 1 0 0 0 0 0 0 0 0 0 0 0 0 0	0 0 0 3 3 5 0 0 0 0 0 0 0 8 8 2 4 0 0 0 0 0 0 0 0 0 0 0 0 0 0 0 0 0 0	0 2 4 3 2 4 11 1 1 2 2 6 2 2 1 1 1 0 0 0 0 0 0 0 0	7 111 3 1 1 1 1 2 2 8 0 9 4 4 1 2 2 0 0 0 0 0 0 0 0 0 0 0 0 0 0 0 0 0	7 117 4 4 2 2 43 0 0 0 3 6 0 0 2 0 4 1 7 7 23 0 0 0 0 0 2 0 0 0 0 0 0 0 0 0 0 0 0	4 9 3 3 3 1 1 1 1 1 1 2 0 0 8 1 1 2 0 0 0 0 0 0 0 0 0 0 0 0 0 0 0 0 0	20 274 11 19 22 12 0 2 4 9 25 4 11 5 3 3 7 5 0 0 0 1 1 1 1 1 1 1 1 1 1 1 1 1 1 1 1	31 853 29 77 620 57 249 1 1 12 9 23 41 46 8 8 28 9 67 7 67 67 2 57	10 131 13 20 98 21 663 1 1 5 5 19 3 16 2 2 2 3 60 0 0 0 0 0 1 1 1 5 5 6 0 0 0 0 0 0 0 0 0 0 0 0 0	0 0 0 0 0 0 0 0 0 0 0 0 0 0 0 0 0 0 0	0 0 0 0 0 0 0 0 0 0 0 0 0 0 0 0 0 0 0	0 0 0 0 0 0 0 0 0 0 0 0 0 0 0 0 0 0 0	89 1306 76 137 749 99 3863 4 18 13 48 75 123 19 86 25 102 21 22 566 3 3 0 2 112 10 9
TOTAL (KARNALI) 69 SUDUR PASHCHIM PROVINCE BAJURA 2 4 5 1 1 1 2 1 7 0 0 0 0 0 23 70 SUDUR PASHCHIM PROVINCE BAJHANG 0 0 0 1 1 1 1 1 1 1 0 0 0 0 0 5 71 SUDUR PASHCHIM PROVINCE DARCHULA 0 0 0 1 7 6 5 7 3 0 0 0 29 29 SUDUR PASHCHIM PROVINCE BAJHANG 0 0 0 0 1 7 6 5 7 3 0 0 0 29 29 SUDUR PASHCHIM PROVINCE BAJHANG 0 0 0 0 0 3 3 16 11 0 0 0 0 33 73 SUDUR PASHCHIM PROVINCE DADELDHURA 0 0 0 1 0 2 2 2 3 7 0 0 0 0 33 74 SUDUR PASHCHIM PROVINCE DADELDHURA 0 0 1 0 2 2 2 3 7 0 0 0 0 55 75 SUDUR PASHCHIM PROVINCE DOTI 4 8 9 6 2 2 20 4 3 1 0 0 0 0 57 75 SUDUR PASHCHIM PROVINCE ACHHAM 0 0 1 10 12 2 9 16 20 4 0 0 0 0 73 76 SUDUR PASHCHIM PROVINCE ACHHAM 0 0 1 10 12 2 9 16 20 4 0 0 0 73 77 SUDUR PASHCHIM PROVINCE KAILALI 1 9 7 12 7 14 23 75 23 0 0 0 171 77 SUDUR PASHCHIM PROVINCE KANCHANPUR 6 4 7 5 4 0 9 19 4 0 0 0 0 58 TOTAL (SUDUR PASHCHIM PROVINCE KANCHANPUR 6 4 7 5 4 0 9 19 19 4 0 0 0 0 58 TOTAL (SUDUR PASHCHIM) 13 25 39 38 26 57 65 155 46 0 0 0 464 TOTAL (NEPAL)	41 42 43 44 45 46 47 48 49 50 51 52 53 54 55 56 60 61 62 63 64 65 66	GANDAKI PROVINCE GANDAKI PROVINCE GANDAKI PROVINCE GANDAKI PROVINCE GANDAKI PROVINCE GANDAKI PROVINCE TOTAL (GANDAKI) LUMBINI PROVINCE KARNALI PROVINCE	TANAHU NAWALPARASI EAST SYANGJA PARBAT BAGLUNG RUKUM EAST ROLPA PYUTHAN GULMI ARGHAKHANCHI PALPA NAWALPARASI WEST RUPANDEHI KAPILBASTU DANG BANKE BARDIYA DOLPA MUGU HUMLA JUMLA KALIKOT DAILEKH JAJARKOT RUKUM WEST	10 9 6 5 1 0 0 0 0 3 0 4 1 1 3 6 3 0 0 0 0 0 0 0 0 0 0 0 0 0	0 0 0 3 3 5 0 0 0 0 0 0 0 8 8 2 2 4 4 0 0 0 0 0 0 0 0 0 0 0 0 0 0 0 0	0 2 4 1 3 2 4 1 1 1 1 2 2 6 6 2 1 1 1 0 0 0 0 0 0 0 0 0 0 0 0 0 0 0 0	7 111 3 1 1 1 1 28 0 0 1 1 2 2 2 2 2 4 4 1 2 8 0 0 0 0 0 0 0 0 0 0 0 0 0 0 0 0 0 0	7 17 4 4 2 2 43 0 0 0 0 0 0 2 0 0 0 0 0 0 0 0 0 0 0 0	4 9 3 3 3 1 1 1 1 1 1 3 9 9 1 1 1 1 2 0 0 0 0 0 0 1 1 0 0 1 1 1 1 1	20 274 11 19 22 12 487 0 0 4 4 9 9 25 4 11 5 3 75 0 0 0 1 1 1 9 0 0 0 0 0 0 0 0 0 0 0 0 0	31 853 29 77 620 57 2497 1 12 9 23 41 46 8 8 28 9 67 7 6 6 257 3 1 1 0 0 1 0 1 0 0 1 0 0 1 0 0 0 1 0	10 131 13 20 98 21 663 1 1 5 5 5 16 2 2 2 3 60 0 0 0 0 1 1 1 5 5 5 5 6 0 0 0 0 0 0 0 0 0 0 0 0 0	0 0 0 0 0 0 0 0 0 0 0 0 0 0 0 0 0 0 0	0 0 0 0 0 0 0 0 0 0 0 0 0 0 0 0 0 0 0	0 0 0 0 0 0 0 0 0 0 0 0 0 0 0 0 0 0 0	89 1306 76 77 749 99 3883 4 18 13 48 75 123 19 86 25 1002 21 22 556 3 3 0 2 12 10 9 12
69 SUDUR PASHCHIM PROVINCE BAJHANG 2 4 5 1 1 2 1 7 0 0 0 0 23 70 SUDUR PASHCHIM PROVINCE BAJHANG 0 0 0 1 1 1 1 1 1 1 0 0 0 0 0 5 71 SUDUR PASHCHIM PROVINCE DARCHULA 0 0 0 1 1 7 6 5 7 3 0 0 0 29 72 SUDUR PASHCHIM PROVINCE BAITADI 0 0 0 0 0 3 3 16 11 0 0 0 33 73 SUDUR PASHCHIM PROVINCE DADELDHURA 0 0 1 0 2 2 3 7 7 0 0 0 0 15 74 SUDUR PASHCHIM PROVINCE DOTI 4 8 9 6 2 20 4 3 1 0 0 0 57 75 SUDUR PASHCHIM PROVINCE ACHHAM 0 0 1 1 2 2 9 16 20 4 0 0 0 57 76 SUDUR PASHCHIM PROVINCE KAILALI 1 9 7 12 7 14 23 75 23 0 0 0 171 77 SUDUR PASHCHIM PROVINCE KAILALI 1 9 7 5 4 0 9 19 4 0 0 0 0 58 76 SUDUR PASHCHIM PROVINCE KANCHANPUR 6 4 7 5 4 0 9 19 4 0 0 0 0 58 76 SUDUR PASHCHIM PROVINCE KANCHANPUR 6 4 7 5 4 0 9 19 4 0 0 0 0 58 76 SUDUR PASHCHIM PROVINCE KANCHANPUR 6 4 7 5 4 0 9 19 4 0 0 0 0 58 76 SUDUR PASHCHIM PROVINCE KANCHANPUR 6 4 7 5 4 0 9 19 4 0 0 0 0 58 76 SUDUR PASHCHIM PROVINCE KANCHANPUR 6 4 7 5 4 0 9 19 4 0 0 0 0 58 76 SUDUR PASHCHIM PROVINCE KANCHANPUR 6 4 7 5 4 0 9 19 4 0 0 0 0 58 76 SUDUR PASHCHIM PROVINCE KANCHANPUR 6 4 7 5 4 0 9 19 4 0 0 0 0 58 76 SUDUR PASHCHIM PROVINCE KANCHANPUR 6 4 7 5 4 0 9 19 4 0 0 0 0 58 76 SUDUR PASHCHIM PROVINCE KANCHANPUR 6 4 7 5 4 0 9 19 4 0 0 0 0 58 76 SUDUR PASHCHIM PROVINCE KANCHANPUR 6 4 7 5 4 0 9 19 4 0 0 0 0 58 76 SUDUR PASHCHIM PROVINCE KANCHANPUR 6 4 7 5 4 0 9 19 4 0 0 0 0 0 88 76 SUDUR PASHCHIM PROVINCE KANCHANPUR 6 4 7 5 4 0 9 19 4 0 0 0 0 0 88 76 SUDUR PASHCHIM PROVINCE KANCHANPUR 6 4 7 5 4 0 9 19 4 0 0 0 0 0 88 76 SUDUR PASHCHIM PROVINCE KANCHANPUR 6 4 7 5 4 0 9 19 4 0 0 0 0 0 88 76 SUDUR PASHCHIM PROVINCE KANCHANPUR 6 4 7 5 4 0 9 19 4 0 0 0 0 0 88 77 SUDUR PASHCHIM PROVINCE KANCHANPUR 6 4 7 5 4 0 9 19 4 0 0 0 0 0 88 77 SUDUR PASHCHIM PROVINCE KANCHANPUR 6 4 7 5 6 8 105 1131 4226 1313 0 0 0 0 0 88 77 SUDUR PASHCHIM PROVINCE KANCHANPUR 6 8 4 7 6 8 105 1131 4226 1313 0 0 0 0 0 88 77 SUDUR PASHCHIM PROVINCE KANCHANPUR 6 8 4 7 6 8 105 1131 4226 1313 0 0 0 0 0 88 78 SUDUR PASHCHIM PROVINCE CONCHANCHAN PROVINCE CONCHANCHAN PROVINCE CONCHANCHAN PROVINCE CONCHANCHAN PROVINCE CONCHA	41 42 43 44 45 46 47 48 49 50 51 52 53 54 55 56 57 58 60 61 62 63 64 65 66 66	GANDAKI PROVINCE GANDAKI PROVINCE GANDAKI PROVINCE GANDAKI PROVINCE GANDAKI PROVINCE GANDAKI PROVINCE TOTAL (GANDAKI) LUMBINI PROVINCE KARNALI PROVINCE	TANAHU NAWALPARASI EAST SYANGJA PARBAT BAGLUNG RUKUM EAST ROLPA PYUTHAN GULMI ARGHAKHANCHI PALPA NAWALPARASI WEST RUPANDEHI KAPILBASTU DANG BANKE BARDIYA DOLPA MUGU HUMILA JUMIA JUMIA KALIKOT DAILEKH JAJARKOT RUKUM WEST SALYAN	10 9 6 5 1 0 0 0 0 0 4 1 1 3 6 3 0 0 0 0 0 0 0 0 0 0 0 0 0	0 0 0 3 5 0 0 0 0 0 0 8 8 2 4 4 0 0 0 0 0 0 0 0 0 0 0 0 0 0 0 0 0	0 2 4 4 3 2 4 1 1 1 1 1 2 2 10 2 6 6 2 1 1 0 0 0 0 0 0 0 0 0 0 0 0 0 0 0 0 0	7 111 3 1 1 1 0 0 1 1 1 2 2 2 0 9 9 4 4 2 2 4 1 0 0 0 0 0 0 0 0 0 0 0 0 0 0 0 0 0 0	7 17 4 4 2 2 2 43 0 0 0 0 0 2 0 0 0 2 2 0 0 0 0 0 0 0 0	4 9 3 3 3 3 1 1 1 1 1 1 2 2 0 0 8 1 1 0 0 0 0 1 1 0 0 1 1 1 1 1 1	20 274 11 19 22 12 0 4 4 9 25 4 12 0 0 11 5 3 7 5 0 0 0 1 0 0 0 0 0 0 0 0 0 0 0 0 0 0 0	31 853 29 77 620 57 1 12 9 23 41 46 8 8 28 9 67 7 6 257 3 1 0 0 10 4 10 4 10 4 10 4 10 10 10 10 10 10 10 10 10 10 10 10 10	10 131 13 20 98 21 1 1 5 5 19 3 16 2 2 2 3 60 0 0 0 0 1 1 1 5 5 6 6 6 6 7 8 9 8 9 8 9 9 9 9 9 9 9 9 9 9 9 9 9	0 0 0 0 0 0 0 0 0 0 0 0 0 0 0 0 0 0 0	0 0 0 0 0 0 0 0 0 0 0 0 0 0 0 0 0 0 0	0 0 0 0 0 0 0 0 0 0 0 0 0 0 0 0 0 0 0	89 1306 76 137 749 99 3863 4 18 13 48 175 123 19 86 25 102 21 22 22 256 3 3 0 2 12 10 9 12
70 SUDUR PASHCHIM PROVINCE BAJHANG 0 0 0 1 1 1 1 1 1 0 0 0 0 5 5 7 1 3 0 0 0 5 5 7 1 3 0 0 0 0 29 9 7 1 1 5 UDUR PASHCHIM PROVINCE DARCHULA 0 0 0 0 1 1 7 6 5 7 3 0 0 0 0 29 9 7 2 5 UDUR PASHCHIM PROVINCE BAITADI 0 0 0 0 0 0 0 3 3 3 16 11 0 0 0 0 3 3 3 7 6 7 8 5 UDUR PASHCHIM PROVINCE DADELDHURA 0 0 0 1 0 0 2 2 3 3 7 0 0 0 0 0 15 7 7 7 5 5 UDUR PASHCHIM PROVINCE DOTI 4 8 9 6 2 20 4 3 1 0 0 0 5 7 7 7 7 5 5 UDUR PASHCHIM PROVINCE ACHIAM 0 0 0 10 12 2 9 9 16 20 4 0 0 0 7 7 8 7 7 7 7 8 5 UDUR PASHCHIM PROVINCE ACHIAM 0 0 0 10 12 2 9 9 16 20 4 0 0 0 7 7 8 7 7 7 7 8 5 UDUR PASHCHIM PROVINCE KAILALI 1 9 7 12 7 14 23 7 5 23 0 0 0 0 17 1 1 1 1 1 1 1 1 1 1 1 1 1 1	41 42 43 44 45 46 47 48 49 50 51 52 53 54 55 56 57 58 60 61 62 63 64 65 66 66	GANDAKI PROVINCE GANDAKI PROVINCE GANDAKI PROVINCE GANDAKI PROVINCE GANDAKI PROVINCE GANDAKI PROVINCE UMBINI PROVINCE LUMBINI PROVINCE KARNALI PROVINCE	TANAHU NAWALPARASI EAST SYANGJA PARBAT BAGLUNG RUKUM EAST ROLPA PYUTHAN GULMI ARGHAKHANCHI PALPA NAWALPARASI WEST RUPANDEHI KAPILBASTU DANG BANKE BARDIYA DOLPA MUGU HUMILA JUMIA JUMIA KALIKOT DAILEKH JAJARKOT RUKUM WEST SALYAN	10 9 6 5 1 0 0 0 0 0 4 1 3 3 0 0 0 0 0 0 0 0 0 0 0 0 0	0 0 0 3 5 0 0 0 0 0 0 0 0 0 0 0 0 0 0 0	0 2 4 3 2 4 1 1 1 1 1 2 2 1 0 0 0 0 0 0 0 1 1 3 1 0 0 0 0 0 0 0 0	7 111 3 1 1 1 1 0 0 1 1 1 2 2 2 2 0 9 9 4 4 2 2 8 0 0 0 0 0 0 0 0 0 0 0 0 0 0 0 0 0	7 117 4 4 2 2 2 43 0 0 0 0 0 2 0 0 4 1 7 7 0 0 0 0 0 0 0 0 0 0 0 0 0 0 0 0 0	4 9 3 3 3 3 1 1 1 1 1 1 2 2 0 0 8 8 1 2 2 2 1 1 0 0 0 1 1 1 0 0 1 1 1 1 1 1	20 274 11 19 22 12 0 2 0 4 9 25 4 11 5 3 75 0 0 0 1 1 0 0 1 1 0 0 0 0 0 0 0 0 0 0 0 0 0	31 853 29 77 620 57 1 12 9 23 141 46 8 8 28 9 67 7 6 6 257 3 1 0 0 1 0 1 0 1 0 1 0 1 0 1 0 1 0 1 0	10 131 13 20 98 21 1 1 1 5 5 1 1 1 5 5 2 2 2 3 6 6 6 7 7 8 9 8 6 9 8 6 9 8 9 9 9 9 9 9 9 9 9 9 9 9 9	0 0 0 0 0 0 0 0 0 0 0 0 0 0 0 0 0 0 0	0 0 0 0 0 0 0 0 0 0 0 0 0 0 0 0 0 0 0	0 0 0 0 0 0 0 0 0 0 0 0 0 0 0 0 0 0 0	89 1306 76 137 749 99 3863 4 18 13 48 13 48 75 123 19 86 25 102 21 22 25 366 3 3 3 0 0 2 12 12 10 9 58
T1 SUDUR PASHCHIM PROVINCE DARCHULA 0 0 0 1 7 6 5 7 3 0 0 0 29	41 42 43 44 45 46 47 48 49 50 51 52 53 54 55 56 57 58 60 61 62 63 64 65 66 67 68	GANDAKI PROVINCE GANDAKI PROVINCE GANDAKI PROVINCE GANDAKI PROVINCE GANDAKI PROVINCE GANDAKI PROVINCE TOTAL (GANDAKI) LUMBINI PROVINCE KARNALI PROVINCE	TANAHU NAWALPARASI EAST SYANGJA PARRAT BAGLUNG RUKUM EAST ROLPA PYUTHAN GULMI ARGHAKHANCHI PALPA NAWALPARASI WEST RUPANDEHI KAPILBASTU DANG BANKE BARDIYA DOLPA MUGU HUMLA JUMLA KALIKOT DAILEKH JAJARKOT RUKUM WEST SALYAN SURKHET	10 9 6 5 1 0 0 0 0 0 3 0 4 1 3 3 0 0 0 0 0 0 0 0 0 0 0 0 0	0 0 0 3 3 5 0 0 0 0 0 0 3 3 1 1 6 0 0 0 0 0 0 0 0 0 0 0 0 0 0 0 0 0	0 2 4 3 2 4 11 1 1 1 2 2 6 6 2 2 1 1 1 0 0 0 0 0 0 0 0 0 0 0 0 0 0 0	7 111 3 1 1 1 2 8 0 1 1 2 2 2 2 0 9 9 4 4 1 1 2 2 0 0 0 0 0 0 0 0 0 0 0 0 0 0 0 0	7 117 4 4 2 2 2 43 0 0 0 0 0 0 0 2 0 0 0 0 0 4 1 1 7 2 0 0 0 0 0 0 0 0 0 0 0 0 0 0 0 0 0 0	4 9 3 3 3 1 1 1 1 1 1 2 0 8 1 1 2 4 0 0 0 0 1 1 0 0 0 1 1 1 0 0 0 1 1 1 0	20 274 11 19 22 12 2 0 4 9 25 4 12 0 11 5 3 7 5 0 0 0 1 1 1 1 1 1 1 1 1 1 1 1 1	31 853 29 77 620 57 249 1 1 12 9 23 41 46 8 8 28 9 67 7 67 7 6 67 7 6 7 6 7 6 7 7 7 7 7	10 131 13 20 98 21 663 1 1 1 5 5 1 1 2 2 3 6 6 0 0 0 0 0 0 0 0 0 0 0 0 0	0 0 0 0 0 0 0 0 0 0 0 0 0 0 0 0 0 0 0	0 0 0 0 0 0 0 0 0 0 0 0 0 0 0 0 0 0 0	0 0 0 0 0 0 0 0 0 0 0 0 0 0 0 0 0 0 0	89 1306 76 137 749 99 3863 4 18 13 48 75 123 19 86 25 102 21 22 556 3 3 0 2 112 10 9 12 10 9 58
TOTAL (NEPAL) TOTAL (NEPAL	41 42 43 44 45 46 47 48 49 50 51 52 53 54 55 56 57 58 60 61 62 63 64 65 66 67 68	GANDAKI PROVINCE GANDAKI PROVINCE GANDAKI PROVINCE GANDAKI PROVINCE GANDAKI PROVINCE GANDAKI PROVINCE TOTAL (GANDAKI) LUMBINI PROVINCE KARNALI PROVINCE	TANAHU NAWALPARASI EAST SYANGJA PARRAT BAGLUNG RUKUM EAST ROLPA PYUTHAN GULMI ARGHAKHANCHI PALPA NAWALPARASI WEST RUPANDEHI KAPILBASTU DANG BANKE BARDIYA DOLPA MUGU HUMLA JUMLA KALIKOT DAILEKH JAJARKOT RUKUM WEST SALYAN SURKHET	10 9 6 5 1 0 0 0 0 3 0 4 1 1 3 6 0 0 0 0 0 0 0 0 0 0 0 0 0	0 0 0 3 3 5 0 0 0 0 0 0 0 8 8 2 2 4 0 0 0 0 0 0 0 0 0 0 0 0 0 0 0 0 0	0 2 4 18 1 1 1 2 2 6 2 2 6 2 1 1 1 0 0 0 0 0 0 0 1 1 1 3 0 0 0 0 0 0	7 111 3 1 1 1 1 28 0 0 1 1 2 2 2 2 4 4 1 2 8 0 0 0 0 0 0 0 0 0 0 0 0 0 0 0 0 0 0	7 117 4 4 2 2 43 0 0 0 3 6 0 0 2 0 0 4 1 7 233 0 0 0 0 0 1 1 0 3 1	4 9 3 3 3 1 1 1 1 1 1 3 9 9 1 1 1 1 1 2 0 0 0 0 0 1 1 0 0 0 1 1 1 1	20 274 11 19 22 12 467 0 0 4 4 9 9 225 4 112 0 0 0 0 115 0 0 0 0 0 0 0 0 0 0 0 0 0 0	31 853 29 77 620 57 2497 11 12 9 23 41 46 8 28 9 67 7 6 6 257 3 1 0 2 1 1 0 2 1 1 0 1 0 1 0 1 0 1 0 1 0	10 131 13 20 98 21 663 1 1 5 5 5 16 2 2 2 3 60 0 0 0 0 1 1 1 5 5 5 5 6 0 0 0 0 0 0 0 0 0 0 0 0 0	0 0 0 0 0 0 0 0 0 0 0 0 0 0 0 0 0 0 0	0 0 0 0 0 0 0 0 0 0 0 0 0 0 0 0 0 0 0	0 0 0 0 0 0 0 0 0 0 0 0 0 0 0 0 0 0 0	89 1306 76 77 749 99 3883 4 18 13 48 75 123 19 86 25 102 21 22 566 3 3 0 2 11 12 19 9 12 9 12 9 58 118
73 SUDUR PASHCHIM PROVINCE DADELDHURA 0 0 1 0 2 2 3 7 0 0 0 0 15 74 SUDUR PASHCHIM PROVINCE DOTI 4 8 9 6 2 20 4 3 1 0 0 0 0 57 75 SUDUR PASHCHIM PROVINCE ACHHAM 0 0 10 12 2 9 16 20 4 0 0 0 0 73 76 SUDUR PASHCHIM PROVINCE KAILALI 1 9 7 12 7 14 23 75 23 0 0 0 171 77 SUDUR PASHCHIM PROVINCE KAILALI 1 9 7 5 4 0 9 19 4 0 0 0 0 58 TOTAL (SUDUR PASHCHIM) 13 25 39 38 26 57 65 155 46 0 0 0 464 TOTAL (NEPAL) 243 181 208 226 266 365 1131 4226 1313 0 0 0 0 8159	41 42 43 44 45 46 47 48 49 50 51 52 53 54 55 56 57 58 60 61 62 63 64 65 66 67 68	GANDAKI PROVINCE GANDAKI PROVINCE GANDAKI PROVINCE GANDAKI PROVINCE GANDAKI PROVINCE GANDAKI PROVINCE TOTAL (GANDAKI) LUMBINI PROVINCE KARNALI PROVINCE SUDUR PASHCHIM PROVINCE	TANAHU NAWALPARASI EAST SYANGJA PARBAT BAGLUNG RUKUM EAST ROLPA PYUTHAN GULMI ARGHAKHANCHI PALPA NAWALPARASI WEST RUPANDEHI KAPILBASTU DANG BANKE BARDIYA DOLPA MUGU HUMLA JUMLA KALIKOT DAILEKH JAJARKOT RUKUM WEST SALYAN SURKHET BAJURA BAJHANG	10 9 6 5 1 0 0 0 0 0 4 1 1 3 6 3 0 0 0 0 0 0 0 0 0 0 0 0 0	0 0 0 3 5 0 0 0 0 0 3 1 1 6 0 0 0 0 8 8 2 4 4 0 0 0 0 0 0 0 0 0 0 0 0 0 0 0 0 0	0 2 4 4 3 2 4 1 1 1 1 1 2 2 10 2 6 6 2 1 1 0 0 0 0 0 0 0 0 0 0 0 0 0 0 0 0 0	7 111 3 1 1 1 0 0 1 1 1 2 2 2 0 9 9 4 4 2 2 4 4 1 1 0 0 0 0 0 0 0 0 0 0 0 0 0 0 0 0	7 17 4 4 2 2 2 43 0 0 0 0 0 2 2 0 0 0 0 2 2 0 0 0 0 0 0	4 9 3 3 3 3 1 1 1 1 1 1 2 2 1 1 1 1 1 5 5 1 1 1 1 1	20 274 11 19 22 12 0 49 25 4 12 0 0 11 5 3 75 0 0 0 1 1 0 0 0 0 0 0 0 0 0 0 0 0 0 0	31 853 29 77 620 57 1 12 9 23 41 46 8 8 28 9 67 7 6 2 57 3 1 0 0 2 1 0 1 0 1 0 1 0 1 0 1 0 1 0 1 0	10 131 13 20 98 21 1 1 1 5 5 19 3 16 2 2 2 3 60 0 0 0 1 1 1 5 5 6 6 6 6 6 6 6 6 6 6 6 6 6	0 0 0 0 0 0 0 0 0 0 0 0 0 0 0 0 0 0 0	0 0 0 0 0 0 0 0 0 0 0 0 0 0 0 0 0 0 0	0 0 0 0 0 0 0 0 0 0 0 0 0 0 0 0 0 0 0	89 1306 76 137 749 99 3863 4 18 13 48 13 48 75 123 19 86 25 102 21 21 22 100 9 12 9 12 9 58 110 23 5
74 SUDUR PASHCHIM PROVINCE DOTI 4 8 9 6 2 20 4 3 1 0 0 0 57 75 SUDUR PASHCHIM PROVINCE ACHIAM 0 0 0 10 12 2 9 9 16 20 4 0 0 0 73 76 SUDUR PASHCHIM PROVINCE KAILALI 1 9 7 12 7 14 23 75 23 0 0 0 171 77 SUDUR PASHCHIM PROVINCE KANCHANPUR 6 4 7 5 4 0 9 19 4 0 0 0 58 TOTAL (SUDUR PASHCHIM) 13 25 39 38 26 57 65 155 46 0 0 0 464 TOTAL (NEPAL) 243 181 208 226 266 365 1131 4226 1313 0 0 0 8159	41 42 43 44 45 46 47 48 49 50 51 52 53 54 55 56 57 58 59 60 61 62 63 64 65 66 67 68	GANDAKI PROVINCE LUMBINI PROVINCE KARNALI PROVINCE SUDUR PASHCHIM PROVINCE SUDUR PASHCHIM PROVINCE	TANAHU NAWALPARASI EAST SYANGJA PARRAT BAGLUNG RUKUM EAST ROLPA PYUTHAN GULMI ARGHAKHANCHI PALPA NAWALPARASI WEST RUPANDEHI KAPILBASTU DANG BANKE BARDIYA DOLPA MUGU HUMILA KALIKOT DAILEKH JAJARKOT RUKUM EAST RUPANDEHI KAPILBASTU DANG BANKE BARDIYA DOLPA MUGU HUMILA JUMLA KALIKOT DAILEKH JAJARKOT RUKUM SALYAN SURKHET BAJURA BAJHANG DARCHULA	10 9 6 5 1 0 0 0 0 4 1 3 3 0 0 0 0 0 0 0 0 0 0 0 0 0	0 0 0 3 5 0 0 0 0 0 0 0 0 0 0 0 0 0 0 0	0 2 4 3 2 4 1 1 1 1 1 2 2 1 0 0 0 0 0 0 0 0 1 1 3 0 0 0 0 0 0 0 0	7 111 3 1 1 1 1 2 2 0 1 1 1 2 2 2 0 9 9 4 2 2 4 1 1 1 0 0 0 0 0 0 0 0 0 0 0 0 0 0 0 0	7 117 4 4 2 2 3 0 0 0 0 3 6 0 0 2 0 4 1 7 23 0 0 0 0 0 1 1 7 1 7	4 9 3 3 3 1 1 1 1 1 1 1 2 2 0 0 0 0 0 0 0 0 1 1 1 1	20 274 11 19 22 12 0 4 9 25 4 11 5 0 0 11 0 0 11 0 0 0 11 0 0 0 11 0 0 0 0 0 0 0 0 0 0 0 0 0	31 853 29 77 620 57 1 12 9 23 41 46 8 8 28 9 67 7 6 6 257 3 1 0 2 1 0 1 0 1 0 1 0 1 0 1 0 1 0 1 0 1	10 131 13 20 98 21 1 1 1 5 5 1 1 1 5 5 2 2 2 3 3 6 6 6 7 6 7 9 8 6 6 7 9 9 9 9 9 9 9 9 9 9 9 9 9	0 0 0 0 0 0 0 0 0 0 0 0 0 0 0 0 0 0 0	0 0 0 0 0 0 0 0 0 0 0 0 0 0 0 0 0 0 0	0 0 0 0 0 0 0 0 0 0 0 0 0 0 0 0 0 0 0	89 1306 76 137 749 99 3863 4 18 13 48 13 48 75 123 19 86 25 102 21 22 21 22 21 22 21 22 21 22 21 22 21 22 21 22 21 22 21 22 21 22 21 22 21 22 21 22 21 22 25 856 3 3 3 0 0 2 12 12 10 9 58 118 23 5
75 SUDUR PASHCHIM PROVINCE ACHHAM 0 0 10 12 2 9 16 20 4 0 0 0 73 76 SUDUR PASHCHIM PROVINCE KAILALI 1 9 7 12 7 14 23 75 23 0 0 0 171 77 SUDUR PASHCHIM PROVINCE KANCHANPUR 6 4 7 5 4 0 9 19 4 0 0 0 58 TOTAL (SUDUR PASHCHIM) 13 25 39 38 26 57 65 155 46 0 0 0 444 TOTAL (NEPAL) 243 181 208 226 266 365 1131 4226 1313 0 0 0 8159	41 42 43 44 45 46 47 48 49 50 51 52 53 54 55 56 57 58 60 61 62 63 64 65 66 67 68 69 70 71 72	GANDAKI PROVINCE LUMBINI PROVINCE LUMBINI PROVINCE LUMBINI PROVINCE LUMBINI PROVINCE LUMBINI PROVINCE LUMBINI PROVINCE LUMBINI PROVINCE LUMBINI PROVINCE LUMBINI PROVINCE LUMBINI PROVINCE LUMBINI PROVINCE LUMBINI PROVINCE LUMBINI PROVINCE LUMBINI PROVINCE LUMBINI PROVINCE LUMBINI PROVINCE LUMBINI PROVINCE LUMBINI PROVINCE LUMBINI PROVINCE KARNALI PROVINCE SUDUR PASHCHIM PROVINCE SUDUR PASHCHIM PROVINCE	TANAHU NAWALPARASI EAST SYANGJA PARRAT BAGLUNG RUKUM EAST ROLPA PYUTHAN GULMI ARGHAKHANCHI PALPA NAWALPARASI WEST RUPANDEHI KAPILBASTU DANG BANKE BARDIYA DOLPA MUGU HUMLA JUMLA KALIKOT DAILEKH JAJARKOT RUKUM WEST SALYAN SURKHET BAJHANG DARCHULA	10 9 6 5 1 0 0 0 0 0 4 1 3 6 3 0 0 0 0 0 0 0 0 0 0 0 0 0	0 0 0 3 3 5 0 0 0 0 0 3 3 1 1 6 6 0 0 0 0 0 0 0 0 0 0 0 0 0 0 0 0	0 2 4 3 2 4 1 1 1 1 1 2 2 6 6 2 2 1 1 0 0 0 0 0 0 0 0 0 0 0 0 0 0 0 0	7 111 3 1 1 1 0 0 1 1 2 2 0 0 9 4 1 1 2 2 0 0 0 1 1 1 1 0 0 1 1 1 1 0 0 4 1 1 1 0 0	7 117 4 4 2 2 3 6 0 0 0 2 0 1 7 7 23 0 0 0 0 2 1 1 7 0 0 1 1 1 7 0	4 9 3 3 3 1 1 1 1 1 1 1 2 2 0 0 8 1 1 1 2 2 4 0 0 0 1 1 1 1 1 5 5 2 2 1 1 6 6 3 3	20 274 11 19 22 12 49 2 2 0 4 9 25 4 11 5 3 7 0 0 0 1 1 0 0 0 1 1 1 1 1 1 1 1 1 1 1 1 1	31 853 29 77 620 57 1 12 9 23 41 46 8 8 28 9 67 7 6 67 7 6 2 2 3 1 1 0 2 3 1 1 0 4 1 0 1 0 1 0 1 0 1 0 1 0 1 0 1 0	10 131 13 20 98 21 663 1 1 1 5 5 1 1 5 5 1 1 2 2 2 3 6 6 6 6 7 7 8 9 8 9 8 9 8 9 9 9 9 9 9 9 9 9 9 9 9 9	0 0 0 0 0 0 0 0 0 0 0 0 0 0 0 0 0 0 0	0 0 0 0 0 0 0 0 0 0 0 0 0 0 0 0 0 0 0	0 0 0 0 0 0 0 0 0 0 0 0 0 0 0 0 0 0 0	89 1306 76 137 749 99 3863 4 18 13 48 75 123 19 86 25 102 21 22 556 3 3 0 2 11 10 9 12 10 9 12 10 9 18 23 55 110 23 33 33 30 48 48 48 48 48 48 48 48 48 48 48 48 48
76 SUDUR PASHCHIM PROVINCE KAILALI 1 9 7 12 7 14 23 75 23 0 0 0 171 77 SUDUR PASHCHIM PROVINCE KANCHANPUR 6 4 7 5 4 0 9 19 4 0 0 58 TOTAL (SUDUR PASHCHIM) 13 25 39 38 26 57 65 155 46 0 0 0 464 TOTAL (NEPAL) 243 181 208 226 266 365 1131 4226 1313 0 0 0 8159	41 42 43 44 45 46 47 48 49 50 51 52 53 54 55 56 57 58 60 61 62 63 64 65 66 67 68 69 70 71 72 73	GANDAKI PROVINCE LUMBINI PROVINCE KARNALI PROVINCE SARNALI PROVINCE SUDUR PASHCHIM PROVINCE SUDUR PASHCHIM PROVINCE SUDUR PASHCHIM PROVINCE	TANAHU NAWALPARASI EAST SYANGJA PARRAT BAGLUNG RUKUM EAST ROLPA PYUTHAN GULMI ARGHAKHANCHI PALPA NAWALPARASI WEST RUPANDEHI KAPILBASTU DANG BANKE BARDIYA DOLPA MUGU HUMLA JUMLA KALIKOT DAILEKH JAJARKOT RUKUM WEST SALYAN SURKHET BAJURA BAJURA BAJURA BAJURA BAJURA BAJURA BAJURA BAJURA BAJHANG DARCHULA BAITADI DADELDHUNG	10 9 6 5 1 0 0 0 0 0 4 1 1 3 6 3 0 0 0 0 0 0 0 0 0 0 0 0 0	0 0 0 3 3 5 0 0 0 0 0 0 8 8 2 4 4 0 0 0 0 0 0 0 0 0 0 0 0 0 0 0 0 0	0 2 4 3 2 4 11 1 1 2 2 6 2 2 1 1 1 0 0 0 0 0 0 0 0 0 0 0 0 0 0 0	7 111 3 1 1 1 0 0 1 1 1 2 2 0 9 4 1 2 4 1 1 0 0 0 1 1 1 1 0 0 1 1 1 0 0 0 0 1 1 1 0	7 117 4 4 2 2 43 0 0 0 3 6 0 0 2 0 0 4 1 7 233 0 0 0 0 1 1 1 1 7 0 2 2	4 9 3 3 3 1 1 1 1 1 1 2 1 1 1 0 0 0 0 1 1 1 1 5 2 1 1 6 6 3 3 2 2	20 274 11 19 22 12 49 25 4 12 0 0 1 15 3 3 7 5 0 0 0 0 1 1 1 1 1 1 1 1 1 1 1 1 1	31 853 29 77 620 57 249 1 12 9 23 41 1 12 9 23 41 1 0 28 9 9 67 7 7 6 2 1 1 0 1 0 1 0 1 0 1 0 1 0 1 0 1 0 1 0	10 131 13 20 98 21 663 1 1 5 5 9 1 1 5 5 9 0 0 0 0 0 1 1 5 0 0 0 0 0 0 0 0 0 0 0 0 0	0 0 0 0 0 0 0 0 0 0 0 0 0 0 0 0 0 0 0	0 0 0 0 0 0 0 0 0 0 0 0 0 0 0 0 0 0 0	0 0 0 0 0 0 0 0 0 0 0 0 0 0 0 0 0 0 0	89 1306 76 77 749 99 3883 4 18 13 48 75 123 19 86 25 102 21 22 566 3 3 0 2 112 10 9 112 9 112 9 118 23 5 118 23 5 29 33 15
77 SUDUR PASHCHIM PROVINCE KANCHANPUR 6 4 7 5 4 0 9 19 4 0 0 0 58 TOTAL (SUDURPASHCHIM) 13 25 39 38 26 57 65 155 46 0 0 0 464 TOTAL (NEPAL) 243 181 208 226 266 365 1131 4226 1313 0 0 0 8159	41 42 43 44 45 46 47 48 49 50 51 52 53 54 55 56 57 58 59 60 61 62 63 64 65 66 67 68 69 70 71 72 73 74	GANDAKI PROVINCE GANDAKI PROVINCE GANDAKI PROVINCE GANDAKI PROVINCE GANDAKI PROVINCE GANDAKI PROVINCE TOTAL (GANDAKI) LUMBINI PROVINCE KARNALI PROVINCE SARNALI PROVINCE SUDUR PASHCHIM PROVINCE SUDUR PASHCHIM PROVINCE SUDUR PASHCHIM PROVINCE SUDUR PASHCHIM PROVINCE	TANAHU NAWALPARASI EAST SYANGJA PARBAT BAGLUNG RUKUM EAST ROLPA PYUTHAN GULMI ARGHAKHANCHI PALPA NAWALPARASI WEST RUPANDEHI KAPILBASTU DANG BANKE BARDIYA DOLPA MUGU HUMLA JUMLA KALIKOT DAILEKH JAJARKOT RUKUM WEST SALYAN SURKHET BAJIRA BAJHANG DARCHULA BAJHANG DARCHULA BAJTADI DADELDHURA DOTI	10 9 6 5 1 0 0 0 0 0 4 1 1 3 6 3 0 0 0 0 0 0 0 0 0 0 0 0 0	0 0 0 3 5 0 0 0 0 0 0 3 1 1 6 0 0 0 0 0 0 0 0 0 0 0 0 0 0 0 0 0	0 2 4 4 3 2 4 1 1 1 1 1 2 2 10 2 6 6 2 1 1 1 0 0 0 0 0 0 0 0 0 0 0 0 0 0 0 0	7 111 3 1 1 1 0 0 11 1 2 2 0 9 4 2 4 1 1 1 0 0 1 1 1 1 0 0 6	7 17 4 4 2 2 3 0 0 0 0 3 6 0 0 2 0 0 4 1 7 7 23 0 0 0 0 1 1 7 0 2 2 2	4 9 3 3 3 3 1 1 1 1 1 1 2 2 0 0 8 1 1 1 1 0 0 0 1 1 1 1 1 1 1 5 2 2 2 2 2 2 2 2 2 3 3 3 3 3 3 3 3 3 3	20 274 111 19 22 12 407 0 2 0 4 9 25 4 115 5 3 75 0 0 1 1 0 0 1 1 0 0 0 1 1 1 1 1 1 1 1 1 1 1 1 1	31 853 29 77 620 57 1 12 9 23 41 46 8 8 28 8 9 67 7 6 2 27 1 0 0 2 1 0 1 0 1 0 1 0 1 0 1 0 1 0 1 0	10 131 13 20 98 21 1 1 5 5 19 3 16 6 2 2 2 3 6 0 0 0 0 1 1 5 5 6 6 6 6 7 8 9 8 9 8 9 9 9 9 9 9 9 9 9 9 9 9 9	0 0 0 0 0 0 0 0 0 0 0 0 0 0 0 0 0 0 0	0 0 0 0 0 0 0 0 0 0 0 0 0 0 0 0 0 0 0	0 0 0 0 0 0 0 0 0 0 0 0 0 0 0 0 0 0 0	89 1306 76 137 749 99 3863 4 18 13 48 13 48 75 123 19 86 25 102 21 21 22 25 102 21 12 20 10 9 112 9 58 118 23 5 29 33 15 5 7
TOTAL (SUDURPASHCHIM) 13 25 39 38 26 57 65 195 46 0 0 464 TOTAL (NEPAL) 243 181 208 226 266 365 1131 4226 1313 0 0 0 8159	41 42 43 44 45 46 47 48 49 50 51 52 53 54 55 56 57 58 59 60 61 62 63 64 65 66 67 68 69 70 71 72 73 74 75 77 77 77 77 77 77 77 77 77	GANDAKI PROVINCE LUMBINI PROVINCE KARNALI PROVINCE SARNALI PROVINCE SARNALI PROVINCE SARNALI PROVINCE SARNALI PROVINCE SARNALI PROVINCE SARNALI PROVINCE SUDUR PASHCHIM PROVINCE	TANAHU NAWALPARASI EAST SYANGJA PARRAT BAGLUNG RUKUM EAST ROLPA PYUTHAN GULMI AARGHAKHANCHI PALPA NAWALPARASI WEST RUPANDEHI KAPILBASTU DANG BANKE BARDIYA DOLPA MUGU HUMILA KALIKOT DAILEKH JAJAKKOT TAJAKKOT SURKHET BAJURA BAJHANG DARCHULA BAJHANG DARCHULA BATALIDI DADELDHURA DOTI ACHHAM	10 9 6 5 1 0 0 0 0 0 4 1 1 3 6 3 0 0 0 0 0 0 0 0 0 0 0 0 0	0 0 0 3 5 0 0 0 0 0 0 0 0 0 0 0 0 0 0 0	0 2 4 4 3 2 4 1 1 1 1 2 2 1 0 0 0 0 0 0 0 0 1 1 3 0 0 0 0 0 0 0 0	7 111 3 1 1 1 0 1 1 1 2 2 0 1 1 1 2 2 0 9 4 2 4 1 1 1 0 0 1 1 1 1 0 6 6 12	7 117 4 4 2 2 2 43 0 0 0 0 0 3 6 0 0 0 4 1 7 7 0 0 1 1 1 7 0 2 2 2	4 9 3 3 3 3 1 1 1 1 1 1 2 2 0 0 8 8 1 2 2 1 1 1 1 1 1 5 5 2 2 2 2 0 9	20 274 11 19 22 12 0 4 9 25 4 11 5 3 75 0 0 1 1 0 0 1 1 1 1 1 1 1 1 1 1 1 1 1	31 853 29 77 620 57 1 12 9 23 41 46 8 8 28 9 67 7 6 6 257 3 1 0 2 1 0 1 0 1 0 1 0 1 0 1 0 1 0 1 0 1	10 131 13 20 98 21 1 1 1 5 5 1 1 1 5 5 2 2 2 3 3 6 6 6 7 9 8 6 7 9 8 6 7 9 9 9 9 9 9 9 9 9 9 9 9 9	0 0 0 0 0 0 0 0 0 0 0 0 0 0 0 0 0 0 0	0 0 0 0 0 0 0 0 0 0 0 0 0 0 0 0 0 0 0	0 0 0 0 0 0 0 0 0 0 0 0 0 0 0 0 0 0 0	89 1306 76 137 749 99 3863 4 18 13 48 13 48 75 123 19 86 25 102 21 22 21 22 21 22 21 22 21 22 21 22 21 22 21 22 21 22 25 56 3 3 3 0 0 12 12 9 58 118 23 5 5 29 33 31 15 57 73
TOTAL (NEPAL) 243 181 208 226 266 365 1131 4226 1313 0 0 0 8159	41 42 43 44 45 46 47 48 49 50 51 52 53 54 55 56 57 58 60 61 62 63 64 65 66 67 68 69 70 71 72 73 74 75 76	GANDAKI PROVINCE GANDAKI PROVINCE LUMBINI PROVINCE KARNALI PROVINCE SARNALI PROVINCE SARNALI PROVINCE SUDUR PASHCHIM PROVINCE	TANAHU NAWALPARASI EAST SYANGJA PARRAT BAGLUNG RUKUM EAST ROLPA PYUTHAN GULMI ARGHAKHANCHI PALPA NAWALPARASI WEST RUPANDEHI KAPILBASTU DANG BANKE BARDIYA DOLPA MUGU HUMLA JUMLA KALIKOT DAILEKH JAJARKOT RUKUM WEST SALYAN SURKHET BAJHANG DARCHULA BAITADI DARCHULA BAITADI DACHULA BAITADI CACHHAM KALIKLI	10 9 6 5 1 0 0 0 0 0 4 1 1 3 6 6 3 0 0 0 0 0 0 0 0 0 0 0 0 0	0 0 0 3 3 5 0 0 0 0 0 0 8 8 2 4 4 0 0 0 0 0 0 0 0 0 0 0 0 0 0 0 0 0	0 2 4 4 3 2 2 4 1 1 1 1 1 2 2 6 6 2 1 1 0 0 0 0 0 0 0 0 0 0 0 0 0 0 0 0 0	7 111 3 1 1 1 0 0 1 1 1 2 2 0 0 9 4 1 1 2 2 2 0 0 0 0 1 1 1 1 0 0 1 1 1 1 1	7 117 4 4 2 2 3 6 0 0 0 0 3 6 6 0 0 2 0 0 4 1 7 2 3 0 0 0 0 1 1 7 0 2 2 7	4 9 3 3 3 1 1 1 1 1 1 1 2 2 0 0 8 1 1 1 2 2 0 0 1 1 1 1 1 5 5 2 2 1 1 6 6 3 3 2 2 2 2 9 1 1 4	20 274 11 19 22 12 0 2 0 4 9 25 4 12 0 0 11 5 3 7 0 0 0 11 0 0 0 11 11 12 13 14 15 16 16 17 17 18 18 18 18 18 18 18 18 18 18	31 853 29 77 620 57 1 12 9 23 141 46 8 8 28 8 29 67 7 6 2 257 3 1 0 2 1 0 2 1 0 1 0 1 0 1 0 1 0 1 0 1 0	10 131 13 20 98 21 1 1 1 5 5 1 1 1 5 5 1 2 2 2 3 6 6 6 7 7 8 9 8 6 6 9 8 6 9 9 9 9 9 9 9 9 9 9 9 9 9	0 0 0 0 0 0 0 0 0 0 0 0 0 0 0 0 0 0 0	0 0 0 0 0 0 0 0 0 0 0 0 0 0 0 0 0 0 0	0 0 0 0 0 0 0 0 0 0 0 0 0 0 0 0 0 0 0	89 1306 76 137 749 99 3863 4 18 13 48 13 48 15 102 21 22 556 3 3 3 0 2 11 10 9 12 10 9 12 10 9 12 10 9 15 55 29 33 15 57 73
	41 42 43 44 45 46 47 48 49 50 51 52 53 54 55 56 57 58 60 61 62 63 64 65 66 67 68 69 70 71 72 73 74 75 76	GANDAKI PROVINCE LUMBINI PROVINCE KARNALI PROVINCE SARNALI PROVINCE SARNALI PROVINCE SARNALI PROVINCE SARNALI PROVINCE SARNALI PROVINCE SARNALI PROVINCE SUDUR PASHCHIM PROVINCE	TANAHU NAWALPARASI EAST SYANGJA PARRAT BAGLUNG RUKUM EAST ROLPA PYUTHAN GULMI ARGHAKHANCHI PALPA NAWALPARASI WEST RUPANDEHI KAPILBASTU DANG BANKE BARDIYA DOLPA MUGU HUMLA JUMLA KALIKOT DAILEKH JAJARKOT RUKUM WEST SALYAN SURKHET BAJHANG DARCHULA BAITADI DARCHULA BAITADI DACHULA BAITADI CACHHAM KALIKLI	10 9 6 5 1 0 0 0 0 0 4 1 3 6 3 0 0 0 0 0 0 0 0 0 0 0 0 0	0 0 0 3 3 5 0 0 0 0 0 0 8 8 2 4 4 0 0 0 0 0 0 0 0 0 0 0 0 0 0 0 0 0	0 2 4 3 2 4 11 1 1 2 2 6 2 2 1 1 1 0 0 0 0 0 0 0 0 1 1 1 2 0 0 0 0	7 111 3 1 1 1 0 0 1 1 2 2 0 9 4 1 2 2 4 1 1 1 0 0 0 1 1 1 0 0 1 1 1 0 0 6 1 1 1 1	7 117 4 4 2 2 3 0 0 0 3 6 0 0 2 0 0 4 1 7 7 2 0 0 0 0 1 1 1 7 0 0 2 2 7 4 4	4 9 3 3 3 3 1 1 1 1 1 1 1 1 1 1 1 1 1 1 1	20 274 111 19 22 12 0 467 0 2 0 4 9 25 4 11 5 0 0 11 5 0 0 0 11 15 0 0 0 16 17 18 19 10 10 10 10 10 10 10 10 10 10	31 853 29 77 620 57 1 12 9 23 41 46 8 28 9 67 7 6 25 10 4 4 3 5 5 7 7 1 7 1 1 7 7 1 1 1 7 7 7 7 7 7 7	10 131 13 20 98 21 1 1 1 5 5 19 3 60 0 0 0 0 1 1 1 5 5 1 1 0 0 0 0 0 0 0 0 0 0 0 0 0	0 0 0 0 0 0 0 0 0 0 0 0 0 0 0 0 0 0 0	0 0 0 0 0 0 0 0 0 0 0 0 0 0 0 0 0 0 0	0 0 0 0 0 0 0 0 0 0 0 0 0 0 0 0 0 0 0	89 1306 76 137 749 99 3003 4 18 13 48 13 48 75 123 19 86 25 102 21 22 21 22 21 22 25 56 3 3 3 0 2 21 12 10 9 12 9 12 9 12 9 18 23 5 5 29 33 15 57 73 73 171
* Data entered in EVARS (other removing displicated) and Line lists sectived offline were adjusted Data sephated on: Menday, September 9, 2024	41 42 43 44 45 46 47 48 49 50 51 52 53 54 55 56 57 58 60 61 62 63 64 65 66 67 68 69 70 71 72 73 74 75 76	GANDAKI PROVINCE GANDAKI PROVINCE GANDAKI PROVINCE GANDAKI PROVINCE GANDAKI PROVINCE GANDAKI PROVINCE TOTAL (GANDAKI) LUMBINI PROVINCE KARNALI PROVINCE SARNALI PROVINCE SUDUR PASHCHIM PROVINCE	TANAHU NAWALPARASI EAST SYANGJA PARRAT BAGLUNG RUKUM EAST ROLPA PYUTHAN GULMI ARGHAKHANCHI PALPA NAWALPARASI WEST RUPANDEHI KAPILBASTU DANG BANKE BARDIYA DOLPA MUGU HUMLA JUMLA KALIKOT DAILEKH JAJARKOT RUKUM WEST SALYAN SURKHET BAJHANG DARCHULA BAITADI DARCHULA BAITADI DACHULA BAITADI CACHHAM KALIKLI	10 9 6 5 1 0 0 0 0 0 4 1 1 3 6 3 0 0 0 0 0 0 0 0 0 0 0 0 0	0 0 0 3 3 5 0 0 0 0 0 0 3 3 1 1 6 0 0 0 0 0 0 0 0 0 0 0 0 0 0 0 0 0	0 2 4 4 3 2 4 1 1 1 1 1 2 2 1 0 0 0 0 0 0 0 0 1 1 1 1	7 111 3 1 1 1 0 28 0 11 1 2 2 0 9 4 2 4 1 1 1 0 0 1 1 1 1 0 0 6 12 12 12 12 5 38	7 17 4 4 4 2 2 3 0 0 0 0 3 6 0 0 2 0 0 4 1 7 7 2 2 0 0 0 1 1 7 0 2 2 7 4 2 6	4 9 3 3 3 3 1 1 1 1 1 1 2 2 0 0 8 1 1 1 1 1 0 0 0 1 1 1 1 1 1 1 6 6 3 2 2 2 2 2 2 0 9 1 1 4 1 0 0 5 7 5 7	20 274 11 19 22 12 407 0 2 0 4 9 25 4 11 5 3 75 0 0 1 1 0 0 1 1 1 1 1 1 1 1 1 1 1 1 1	31 853 29 77 620 57 1 12 9 23 41 46 8 8 28 8 9 67 7 6 2 27 1 0 2 3 1 1 0 4 1 0 7 7 7 7 7 7 7 7 7 7 7 7 7 7 7 7 7 7	10 131 13 20 98 21 1 1 5 5 19 3 16 6 2 2 2 3 6 0 0 0 0 1 1 5 5 6 6 6 7 8 9 8 9 8 9 9 9 9 9 9 9 9 9 9 9 9 9	0 0 0 0 0 0 0 0 0 0 0 0 0 0 0 0 0 0 0	0 0 0 0 0 0 0 0 0 0 0 0 0 0 0 0 0 0 0	0 0 0 0 0 0 0 0 0 0 0 0 0 0 0 0 0 0 0	89 1306 76 137 749 99 3663 4 18 13 48 13 48 75 123 19 86 25 102 21 22 25 56 3 3 0 2 12 10 9 12 9 12 9 58 111 23 55 77 73 171 58
	41 42 43 44 45 46 47 48 49 50 51 52 53 54 55 56 57 58 60 61 62 63 64 65 66 67 68 69 70 71 72 73 74 75 76	GANDAKI PROVINCE GANDAKI PROVINCE GANDAKI PROVINCE GANDAKI PROVINCE GANDAKI PROVINCE GANDAKI PROVINCE TOTAL (GANDAKI) LUMBINI PROVINCE KARNALI PROVINCE SARNALI PROVINCE SUDUR PASHCHIM PROVINCE	TANAHU NAWALPARASI EAST SYANGJA PARRAT BAGLUNG RUKUM EAST ROLPA PYUTHAN GULMI AARGHAKHANCHI PALPA NAWALPARASI WEST RUPANDEHI KAPILBASTU DANG BANKE BARDIYA DOLPA MUGU HUMILA JUMLA KALIKOT DAILEKH JAJARKOT RURANDEN SURKHET BAJURA BAJHANG DARCHULA BAJHANG DARCHULA BAITADI DADELDHURA DOTI ACHHAM KAILALI KANCHANPUR	10 9 6 5 1 0 0 0 0 0 4 1 3 6 3 0 0 0 0 0 0 0 0 0 0 0 0 0	0 0 0 3 5 0 0 0 0 0 0 0 0 0 0 0 0 0 0 0	0 2 4 3 2 4 1 1 1 1 2 2 1 1 0 2 6 6 2 1 1 1 0 0 0 0 0 0 0 0 0 0 0 0 0 0 0 0	7 111 3 1 1 0 11 1 2 28 0 11 1 2 2 0 9 4 2 4 1 1 1 0 0 1 1 1 1 0 0 6 1 1 1 1 1 1 0 6 1 1 1 1	7 17 4 4 2 2 3 0 0 0 0 3 6 0 0 2 0 4 1 7 7 0 0 0 1 1 7 0 2 2 2 7 4 26 266	4 9 3 3 3 3 1 1 1 1 1 1 2 2 0 0 8 1 1 2 2 1 1 1 1 1 5 2 2 1 1 6 6 3 3 2 2 2 2 2 0 9 9 1 1 4 1 0 1 5 7 3 6 5	20 274 11 19 22 12 407 0 2 0 4 9 25 4 11 5 3 75 0 0 1 1 0 0 1 1 1 1 1 1 1 1 1 1 1 1 1	31 853 29 77 620 57 1 12 9 23 41 46 8 8 28 8 9 67 7 6 2 27 1 0 2 3 1 1 0 4 1 0 7 7 7 7 7 7 7 7 7 7 7 7 7 7 7 7 7 7	10 131 13 20 98 21 1 1 5 5 19 3 16 6 2 2 2 2 3 6 6 7 8 8 9 8 1 1 1 1 5 5 6 6 7 8 9 8 9 9 9 9 9 9 9 9 9 9 9 9 9	0 0 0 0 0 0 0 0 0 0 0 0 0 0 0 0 0 0 0	0 0 0 0 0 0 0 0 0 0 0 0 0 0 0 0 0 0 0	0 0 0 0 0 0 0 0 0 0 0 0 0 0 0 0 0 0 0	89 1306 76 137 749 99 3663 4 18 13 48 13 48 75 123 19 86 25 102 21 22 21 22 2566 3 3 3 0 2 12 12 10 9 12 9 58 111 23 55 29 33 15 57 73 171 58 464 8159

SITUATION OF CHOLERA IN NEPAL

(Lalitpur, Kathmandu, Kailali, Rolpa, Pyuthan, Makawanpur, Sindhupalchowk)

Situation Report #16 09 September 2024



HIGHLIGHTS

As of 09 September 2024, a total of 80 cases of Cholera has been identified from Lalitpur (52), Kathmandu (12), Kailali (8), Pyuthan (2), Makawanpur (1), Rolpa (4), Sindhupalchowk (1) of Nepal. All 80 cases have recovered.

New culture confirmed cases in the last 24 hours: 0 Number of days since last confirmed case: 5 Days

Current admission: 0

No deaths associated with Acute Watery Diarrhea or Cholera has been reported as of today. Each district has separate focal outbreaks that are not linked to each other.

Lalitpur: 19 July 2024: 16-year-old male with suspected diarrhea and vomiting was confirmed as cholera on 22 July 2024. Additional 10 cases have been reported with links to the first case all residing in Rehab center (with inhabitants-67) in Godawari Municipality, ward-14. Remaining cases not linked to rehab center and sporadic.

Kailali: 25 July 2024: 2 cases of culture confirmed Cholera was reported from Dhangadhi Sub-Metropolitan, Ward-1, Kailali. Additional investigation identified 6 culture confirmed cases in a congregated household with 6 families. No new case detected till date.

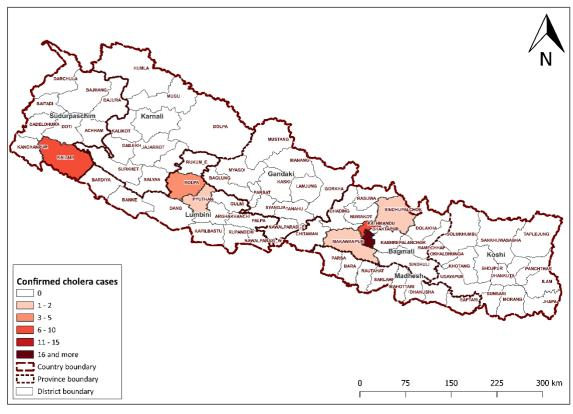
Kathmandu: 29 July 2024: 1 new case identified from Balkhu. 2 stool confirmed case of Cholera reported till date. Active case finding by local RRT ongoing in Balkhu. Kathmandu cases are also

Pyuthan: 4 August 2024: 2 new culture confirmed cases of Cholera has been reported from Gaumukhi Rural Municipality, ward-5 from Lumbini Province. A total of 10 suspected cases from same family had symptoms of AWD since 1 August. Member of family have travel history to India. No new case detected.

Makawanpur: 21 August 2024: 1 case has been detected in Hetauda. Initiation of active case finding. Rolpa: 28 August 2024: 4 new confirmed cases reported from Rolpa Hospital (Rolpa municipality ward 2 and 10). All recovered. No new cases reported

Sidhupalchowk: 3 September 2024: One case detected in a referred patient with symptoms of acute watery diarrhea. No new case detected following active case search.

Figure 1: Reported Confirmed Cholera Cases as of 09 September 2024 (n=80)



IN NUMBERS

As of 09 September 2024

Lalitpur 1.

Confirmed cases

Hospitalized cases

Death

Kathmandu 2

12

Confirmed cases

Hospitalized cases

Death

3. Kailali

Confirmed cases

Hospitalized cases

Death

4. Rolpa

Confirmed cases

Hospitalized cases

Death

5. **Pyuthan**

Confirmed cases

Hospitalized cases

Death

Makawanpur 6.

n

Confirmed cases

n

Hospitalized cases

0

Death

Sindhupalchowk 1.

Confirmed cases

Hospitalized cases

Death



CONTEXT AND CHALLENGES

- In Nepal, Cholera has been endemic with numerous sporadic outbreaks in the past.
- Majority of the cases gets reported as large outbreak of Acute Watery Diarrhea (AWD) and sporadically gets reported through national EWARS system as Acute Gastroenteritis (AGE) or culture confirmed cases of Cholera.
- The country is at high risk for outbreaks due to a steady increase in urban population density accompanied by an inadequate supply of safe drinking water and pre-existing sanitation and sewage infrastructure concerns.

Contributing factors:

- O Chlorine untreated community supply water used for drinking
- Heavy rainfall and drainage overflow causing contamination of water sources
- Lack of proper Food hygiene monitoring mechanism
- O Rapid in and out migration and rapid urbanization
- o Insufficient resources to conduct effective response activities in hot spots.



EPIDEMIOLOGICAL UPDATE

- In Nepal, as of 02 September 2024, a total of 80 culture confirmed cases of cholera have been reported, of which all were screened by RDT as per the national RDT testing protocol. Six separate foci have been reported. There are no epidemiological linkages between reported districts, however recent sporadic cases might have epi link in two districts of Kathmandu Valley.
- Cases continue to be confirmed by culture in reference laboratory of the country, indicating active circulation of Vibrio cholerae O:1 Ogawa and three cases of O:1 Hikojima in Lalitpur and one patient in Sindhupalchowk. Based on the achieved report, among 80 reported cases 42 are male, 38 are female and 12 are aged 14 years and younger, 4 years being the youngest (figure 3).
- Majority of the cases reported some or severe signs of dehydration requiring hospital admission and antibiotic treatment.
- No deaths of cholera confirmed case have been reported (Case Fatality Rate 0%) from reported districts.
- Cluster outbreak was reported in Lalitpur (n=10, 14.9%) from a drug rehab center (with 67 inhabitants) in Godawari Municipality, ward 14. All cases in rehab centers had common exposure. One caretaker in treating hospital was confirmed for cholera after 3 days of exposure Remaining sporadic cases are being notified from Lalitpur associated with flood water entering houses. There is continued transmission in Lalitpur requiring enhanced response. Lalitpur and Kathmandu Districts have been showing sustained transmission.
- Similarly, Kailali reported 8 confirmed cases (28.6%) from a same household with 6 families (28 member) residing on Dhangadhi-1, Tribeni Chowk. The epidemic was linked fecal contaminated stored drinking water likely to be contaminated from a carrier source. No new cases have been reported recently.
- Similarly, Pyuthan District reported 2 confirmed cases (20%) from a single family (10 member) in Gaumukhi Rural Municipality Ward-5, Lumbini Province. Two members have travel history to India in last seven days, however, not enough evidence on epilinkage. No new cases have been reported from same foci however, 1 case was reported in a referred case from Butwal however preliminary investigation relates exposure in Kathmandu Valley.
- Lately, new case detected in Hetauda, Makawanpur referred to Patan Hospital. No case reported from Makwanpur
- Recently, on August 23, 2024, Rolpa hospital admitted 10 patients with AWD. Rapid diagnostic tests (RDTs) were performed on seven of these patients, five of whom tested positive. Samples from the positive cases were collected on August 24 and sent to PPHL, Lumbini for culture, with four testing positive for *Vibrio cholerae* on August 28. Three of these cases belonged to the same family from Rolpa-10, while one was from Rolpa-2. All patients have been treated and discharged, with no new cases reported. The affected families had no recent travel history or unusual food consumption, and it was noted that the community drinks untreated water directly from the source.

• On 3 September 2024, one culture confirmed case was detected in a referred patient from Barabise of Sidhupalchowk. Active case search conducted. No new cases detected.

Figure 2. Distribution of confirmed cases of cholera by districts in Nepal as of 09 September 2024

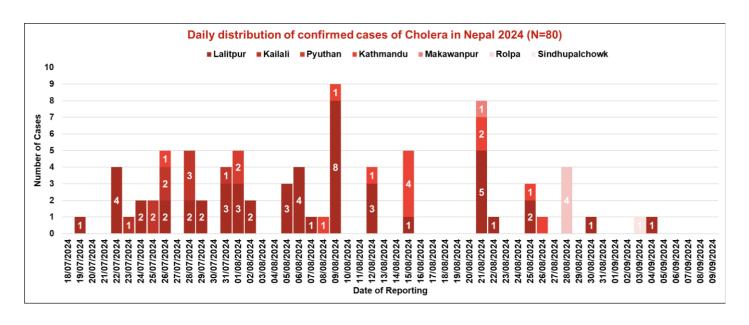


Figure 3. Distribution of suspected cases of cholera by age - sex in Nepal as of 09 September 2024

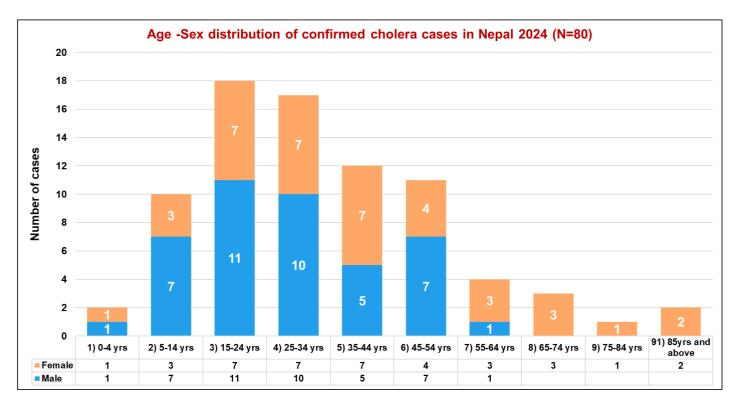
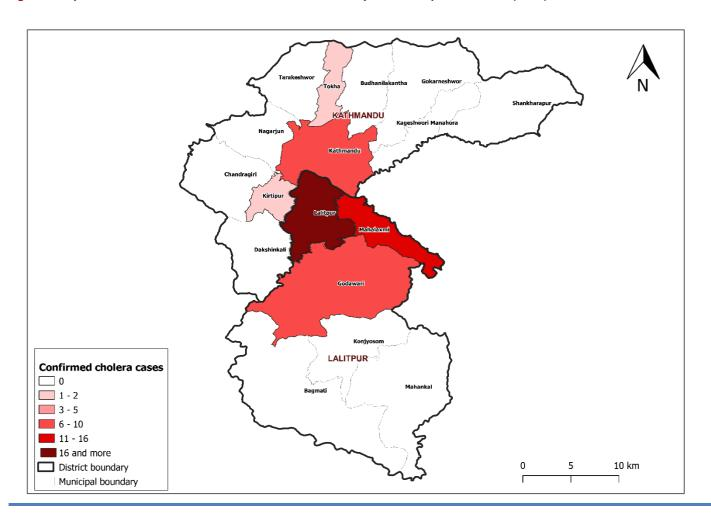


Figure 4. Reported Confirmed Cholera Cases in Kathmandu Valley as of 06 September 2024 (n=64)



200

RESPONSE

EDCD continues to support national health authorities and operational partners in provinces and districts in prioritizing the cholera response in affected districts. Overall responses as follows:

Coordination and leadership

- Ongoing coordination with all three Provincial health Ministries, Provincial health directorates, PHEOCs, District Administrative Offices (DAO), Disaster Management Committees, provincial public health labs, National reference laboratory (NPHL) and health facilities daily for enhanced responses.
- Local municipalities coordinating with respective districts and Districts Administrative Offices (DAO) for effective response through meetings
- Coordination meeting is held to discuss and strategize the cholera response in affected districts, coordinated from PHEOCs.
- WASH cluster meetings involving all stakeholders to channelize responses at provincial and local municipality levels.
- Open communication and collaboration with all partners involved in the response including WHO, UNICEF and other local NGOs (eg, ENPHO Nepal, Red cross and Water Aid).
- Expert meeting to discuss on the current situation and seek exert advice and dissemination of recommendations
- Presentation of the disease's epidemiological situation at coordination meetings at EDCD, Provincial meetings and a WASH cluster meeting.
- EDCD and provinces coordinating with sentinel hospitals in affected districts for preparedness

Epidemiological and laboratory surveillance

- Health Directorate and affected district have mobilized the Rapid Response Teams (RRTs) from districts and local municipalities for active case finding and testing for laboratory conformation of cases. Federal RRTs provided technical support in Kathmandu Valley.
- In addition, Health directorates continue to monitor and support the rapid investigation of cholera alerts and response activities including supporting alignment of trained Field Epidemiologists to support surveillance and alert investigation activities.
- Investigation and response were carried out with 100% of alerts were investigated within 48 hours by the RRT teams in Lalitpur and Kailali.
- Provincial PHEOCs coordinated the collection and transportation of samples to reference labs for initial confirmation.
 Also, coordinated testing of water samples from various sites for Fecal E. Coli detection as a proxy indicator to Vibrio Cholera. Logistics demands are being met in culture sites like
- Targeted Surveillance in few districts with Enhancing Cholera control (ECHO) Project In Nepal
- EDCD coordinating with sentinel sites and districts to meet the demand of Cholera RDTs (RDT based Cholera Surveillance SOP; https://edcd.gov.np/resource-detail/sop-rdt-based-cholera-surveillance-2024)
- Continued media monitoring from PHEOCs in affected provinces.
- Call center (1115) mechanism being used for active follow up of cases and signal detection for acute watery diarrhea
- Detailing of epidemiological and response data via event management systems
- Information compilation and coordination via PHEOCs

Case management

- All health facilities (n=144) have been alerted by the provincial and district offices to prepare for case management and referral services.
- Logistic supplies like ORS, IV fluids and stock of doxycycline tablets have been assessed from nearby outbreak health facilities including Sukraraj Tropical and Infectious Disease Hospital (STIDH), Seti Hospital, Pyuthan District Hospital, and other nearby private hospitals.
- Seti Hospital, Pyuthan hospital, PAHS, KIST, STIDH have managed majority of the case. Cholera kits arranged for strategic placement
- An outreach clinic was established in Rolpa

WASH

Awareness activities:

- Dissemination of WASH and cholera-related messages through social media platforms such as Facebook and Instagram.
- Orientation on cholera prevention and control for the ward elected members and the community disaster management committee of Kathmandu.
- Orientation on WASH and cholera prevention and control for the youth at School in Kathmandu Metropolitan City.
- Orientation on WASH and cholera prevention and control for youth club members, women's groups, and FCHVs.

Response activities:

Godawari Municipality

- Demonstration of preparing 1% chlorine solution using bleaching powder and FRC test methods for the members of the Rehabilitation Center.
- Support of 5 liters of 1% chlorine solution to the members of the Rehabilitation Center at Godawari Municipality, Ward No. 14.
- Provided orientation on preparing a 1% chlorine solution using bleaching powder, mass chlorination, and FRC test methods to the water users and sanitation committees of Godawari Municipality. 60 people were trained.
- Provided Piyush Plus to Godawari Municipality, Ward No. 14, for distribution to the necessary households.

Lalitpur Metropolitan City

- Completion of disinfection of Rehab center with drinking water and sanitation authorities testing levels of FRC (maintained at 0.2mg/l on 25 July)
- Orientation on hand hygiene and Point-of-Use (PoU) options provided to the community members in Lalitpur Metropolitan City, Ward No. 8.
- Water quality testing using P/A vials for three different water sources in the same area.
- School awareness and rallies being organized in ward 27 of Lalitpur in coordination with ENPHO. Booth to be set up
 with help of FCHVs, orientation ongoing
- Sites with mass gathering like Nagdah Festival gathering has been alerted and WASH awareness
- Miking and jingles have been carried out by Metropolitan police

Mahalaxmi Municipality

- Mayor, ward offices, management committee oriented on Cholera, day after case identification
- Rallies have been organized in wards
- WASH clusters and health facilities have been re-sensitized
- Sensitization meeting held on with mayor, ward officials, WASH stakeholders, organized by Lalitpur district

Dhangadhi Sub-metropolitan

- With coordination with Khane Pani Sansthan, distribution of PIYUS carried out in households
- FCHVs were deployed for health education and awareness in the community
- More WASH related items like PIYUSH and Chlorine tablets are being

Gaumukhi Rural Municipality

- Awareness programs on drinking boiled water, water purification methods and hand washing conducted.
- On 03 Aug, meeting called by the Health Directorate to all the health offices for preparedness and response alerting spread of cases.
- Mapping of buffer stocks for WASH inventory at the district and local levels

Kathmandu Metropolitan City

- Active WASH activities being carried out in Ward 11, 12, 13 with support from ECHO Nepal.
- Information on recent cases have been shared to target WASH campaign

Rolpa Municipality

- Local Rapid Response Team (RRT) was deployed, IEC materials were disseminated, miking was done to inform the community about drinking boiled water and water purification methods.
- The Ama Samuha group was mobilized
- The community's water tank was cleaned

Risk communications and community engagement

- Cholera awareness brochures were distributed by local RRTs and district Offices.
- 10,000 pieces WASH and Cholera materials, 10,000 Pcs of Aqua tabs distributed, and miking done with support from 31 volunteers from Nepal Red Cross Societies (NRCS)
- Public Service Announcement (PSA) have been developed and disseminated in coordination with National Health Information.
- Health Directorate in the provinces rolling out risk communication and community engagement activities by activating WASH cluster.
- Cholera awareness messages is being circulated via MOHP Viber group.
- Districts have mobilized FCHV for hygiene awareness
- Press briefing done by District Health Offices maintaining one door information sharing mechanism

Vaccination

- Initiation on discussion on use of reactive vaccination campaign
- Nepal has conducted OCV campaigns in Saptari, Kapilvastu and Kathmandu Valley
- Since 2020, Ministry of Health and Population in collaboration with International Vaccine Institute's Enhancing Cholera control in Nepal (ECHO-N) with a specific objective to prevent and control cholera epidemics and strengthen capacities of local public health service to sustainably conduct cholera and diarrheal disease surveillance and control. (ref; https://edcd.gov.np/resource-detail/cholera-outbreak-response-immunization-strategic-guideline)

Supplies and Logistics

- EDCD continues to support the cholera response in Lalitpur, Kathmandu, Kailali, Pyuthan, Makwanpur, Rolpa and Sidhupalchowk districts in coordination with the management division (MD) and Provincial Health Logistic Management Committee (PHLMC).
- Cholera Kits have been placed for surge case management.



जर्मी तथा वर्षायामसंजै फैलने काडा पखाला तथा हैजा जस्ता पानीजन्य रोगहरूबाट बच्न खाना खानु/खुवाउनु अधि र चर्पी प्रयोग गरेपिछ साबुन पानीले मिचिमिचि हात धुने

जस्ता व्यक्तिगत सरसफाई अपनाऔं ।

राष्ट्रिय स्वास्थ्य शिक्षा, सचना तथा सञ्चार केन्द्र

स्वास्थ्य तथा जनसंख्या मन्त्रालय



जर्मी तथा वर्षायामरंजै फैलने भाडा प्रसाला तथा हैजा जस्ता पानीजन्य रोगहरूबाट बच्न बासी सडेगलेका भिजा भन्केका खानेकुरा नखाऔं। काँचै खान मिल्ने फलफूल तथा तरकारी शुद्धिकरण गरेको पानी प्रयोज जरी राम्री सफा जरेर मात्र खाओं।





स्वार्थ्य सवा प्रदान जन (निजा तथा सरकारा) संस्थाहरूल कुनैपनि समुदायको एउटै वडा/टोल वा वस्तीबाट एक हप्ता मित्रमा ५ जना भन्दा बढि काडा-पखालाका विरामीहरू देखा परेमा ईपिडिमियोलोजी तथा रोज नियन्त्रण महाशाखाको

टोल फी नम्बर १११५ मा

कल गरि जानकारी गराउनुहुन अनुरोध छ ।

